
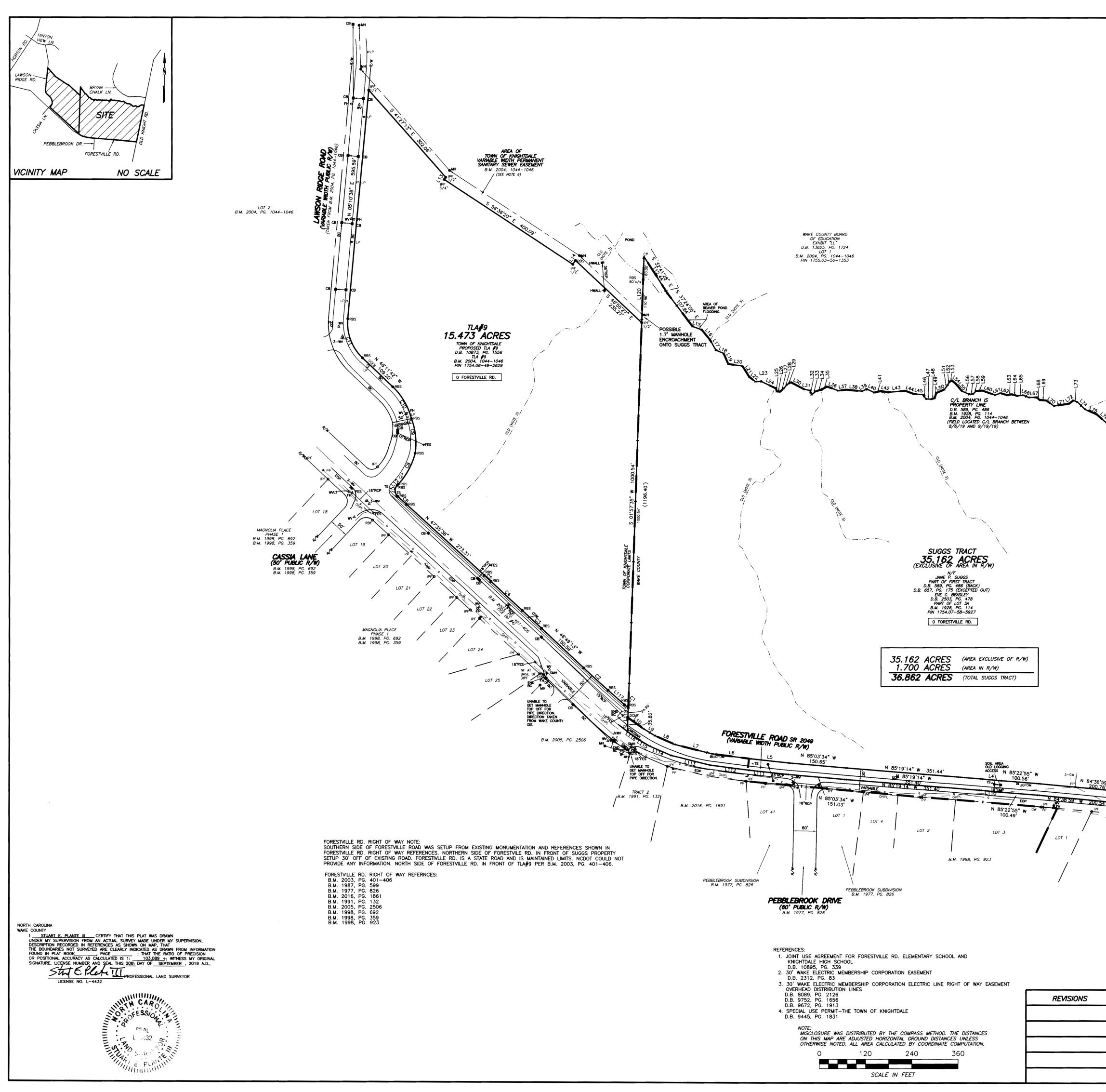
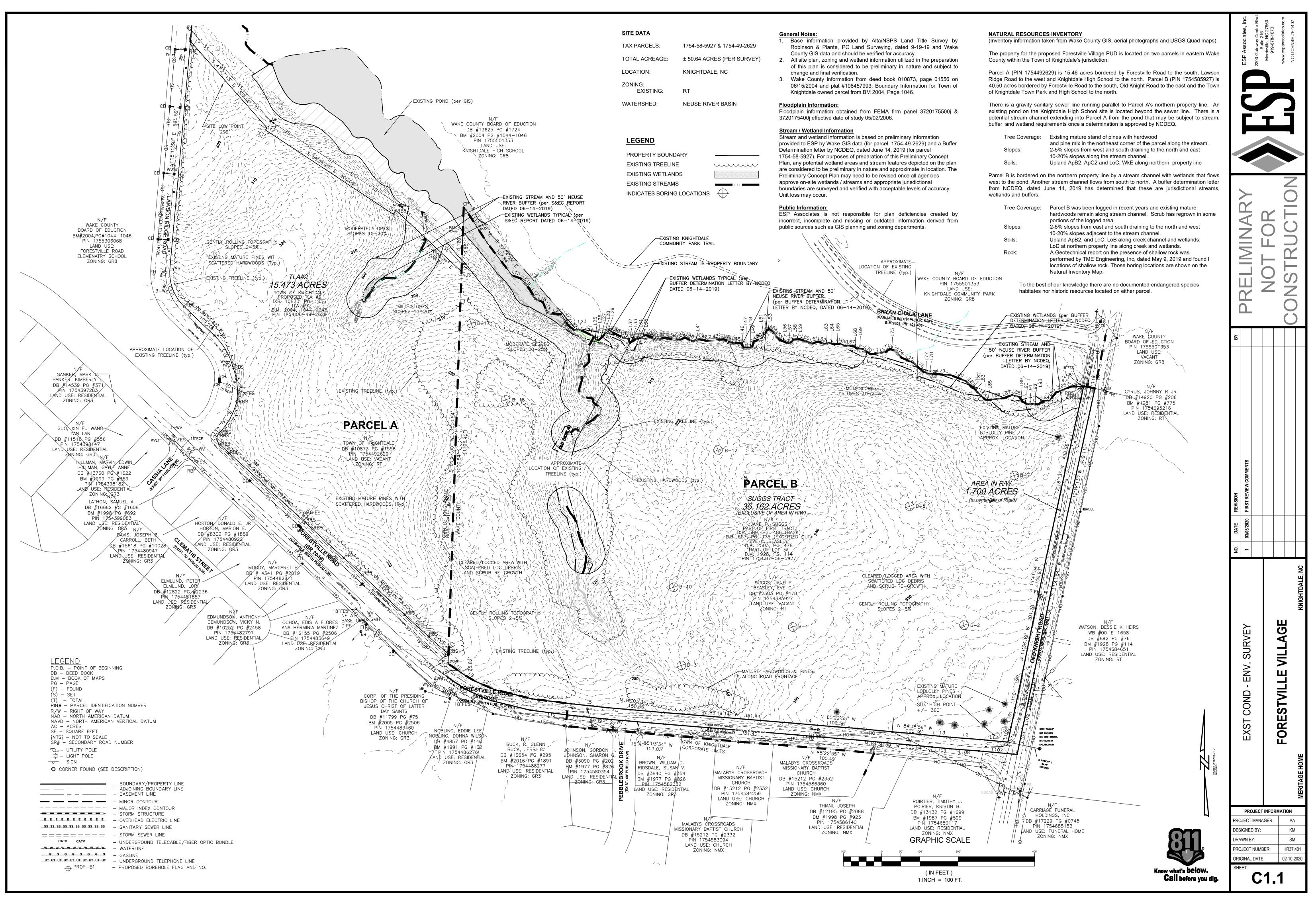
	~					11		
Run Lu	infaloe Rd				4		1	
	The last	Old/Crews	Buttaloe	Samacraw Dr		, H		
	Uburnie-Rd	~			ad	Tot	dd-i	
Pet Crossro	ads of Old Lewi	is Farm R	Canada Ad	· ,	Horton			
		R-	Ceek	Ŧ		harita-Craek		
Wil-Mar G Course		1	A Honorea	d Knight R	Marks Cr	Purys	ar-I	
				- OF				
Bet	averdam	Forestville Rd	did Crew			irka :Craok_R		
649			Kaiah)	64		
PH	High D		SITE	Knightdale Bly	d Morring	(D+)		
Mintor Of			A LL		Fiyer Way	12		
A	Shoppes at Midway Plantation-			Carolina A		aths Creek		
VICINITY MAP		(-0) of			SCA	LE: 1" = 1,000	· ·	
INDEX OF S	HEETS						-	
SHEET NO.	SHEET NAME					NAL DATE	REVISION DATE	I
C0.0 C1.0	COVER SHEET BOUNDARY SU				02-10- 02-10-		03-05-2020 03-05-2020	
C1.1 C1.2	EXISTING CONI		NVIRONMENTAL SURVEY		02-10- 02-10-		03-05-2020 03-05-2020	
C2.0	ILLUSTRATIVE		-		02-10-		03-05-2020	
C2.1 C2.2	SITE PLAN PHASING PLAN	1			02-10- 02-10-		03-05-2020 03-05-2020	
C3.0			I		02-10-		03-05-2020	
C3.1 C4.0	SIGNAGE PLAN UTILITY PLAN	N			02-10- 02-10-		03-05-2020 03-05-2020	
C5.0 C6.0	STORMWATER OPEN SPACE P		MENT		02-10- 02-10-		03-05-2020 03-05-2020	
L1.0		-	-		02-10-		03-05-2020	
L1.1 A1.0	LANDSCAPE AI		NG DETAILS E-FAMILY ELEVATIONS		02-10- 02-10-		03-05-2020 03-05-2020	
A1.1 EX-1			HOME ELEVATIONS	ITS	02-10- 02-10-		03-05-2020 03-05-2020	
EX-2			ENTRY MONUMENT EXHIBITS		02-10-		03-05-2020	
EX-3	FORESTVILLE	VILLAGE (OPEN SPACE EXHIBITS		02-10-	2020	03-05-2020	
SITE DATA FOR	FORESTVILLE V	/ILLAGE						
TAX PARCEL ID:			1754585927, 1754492629		ONAL OF AL OPEN	PEN SPACE:	REQUIRED	PROPOSED
TOTAL SITE AREA:	EDICATION (PROPOS		KNIGHTDALE, NORTH CAROLINA +/- 50.64 ACRES (PER SURVEY) +/- 1.11 ACRES	101.	ACTIVE	OPEN SPACE*	2.27 ACRES 2.27 ACRES 2.27 ACRES	15.85 ACRES 2.32 ACRES 13.53 ACRES
TOTAL DEVELOPAB	· ·		+/- 49.53 ACRES +/- 46.30 ACRES		MINIMUN	1 OF 50% OF TOTAL	2.27 ACRES - REQUIRED OPEN SPA REATION OPEN SPACE	CE SHALL BE ACTIVE
FUTURE NEIG	BORHOOD RETAIL		+/- 40.30 ACRES +/- 3.23 ACRES		RIX (KNIC	GHTDALE UDO, SEC	CTION 7.3)	
ZONING: EXISTING: PROPOSED:		RT PUD	- NMX		BEDRO S	' <u>Y:</u> 270 UNITS / 46 <u>OMS:</u> INGLE-FAMILY: 86 OWNHOMES: 184	= UNITS x 3.5** =	5.83 DU/AC 761 BEDROOMS 301 BEDROOMS 460 BEDROOMS
WATERSHED:			SE RIVER BASIN LOODPLAIN IS LOCATED ON-SITE	DRO	**	(PER UDO SECTIO		
TOTAL PROPOSED	LOTS		OTS/UNITS	FRO	***RECI SECTIC	REATION OPEN SP N 7.3)	CE DEDICATION MATE	RIX (KNIGHTDALE UDO,
35' x 110' SING TOWNHOMES	GLE FAMILY:	86 L0		REO	761 BEI	DROOMS \times 260 = 19 PEN SPACE = 4.54	7,860 SF	N SFACE (SF)
POTENTIAL DENSIT		+/- 5.	83 DU/AC (270 / 46.3)				SPACE (50% OF 4.67 AG	C) = 2.27 ACRES
SINGLE-FAMILY REQUIR		ACE PER BE	DROOM, 2 MAXIMUM		E: UIRED: POSED:		4.63 AC 4.63 AC MIN.	
• TOWNHOMES:			VITH 2 CAR DRIVEWAY	LINK / NOE		:	17 LINKS / 11	NODES = 1.55 XHIBIT ON SHEET 2.2)
REQUIR PROVID	ED: 2-CA		DROOM, 2 MAXIMUM VITH 2 CAR DRIVEWAY	TYPICAL LO	_	ACKS: IGLE FAMILY LOT	тоwnно	
ON-STREET PARKIN INTERNAL STRE		PACES PRO	/IDED	FRON SIDE: REAR (FROI	T: 7' I (20	10' MIN MIN, 3.5' PER SIDE % OF LOT WIDTH) 30'	10'	MIN, 25' MAX MIN (6' PER SIDE)
ENGINEERII	NG FIRM:		SOCIATES, INC.		PF		ERS	
ADDRESS: PHONE:			TEWAY CENTRE BLVD, SUITE VILLE, NC 27560 3-1070	= 216	PA	RCEL 1:		
MOBILE: CONTACT:		(919) 570			PII PA		1754492629 15.473 ACRES	
DEVELOPE	<u>२:</u>		GE HOMES OF THE CAROLIN RRINGTON MILL BLVD., STE.				KNIGHTDALE, TO	
PHONE:		MORRIS (919) 410	VILLE, NC 27560)-0926	100			950 STEEPLE SQU KNIGHTDALE, NC (919) 217-2200	
CONTACT: TRAFFIC EN		MARTIN RAMEY	FUCHS KEMP & ASSOCIATES					
ADDRESS:	<u> </u>	5808 FA RALEIGI	RINGDON PLACE, STE. 100 I, NC 27609		PA Pli	NRCEL 2:	1754585927	
PHONE: REVIEW AG	FNCV	(919) 872 TOWN C			PA	ARCEL SIZE:	35.162 ACRES	
<u>REVIEW AG</u> ADDRESS:		950 STE KNIGHT	<u>F KNIGHTDALE, NC</u> EPLE SQUARE COURT DALE, NC 27545				SUGGS, JANE P., BEASLEY. EVE C. 1507 TRAILWOOD	
PHONE:		(919) 217	7-2400				RALEIGH, NC 276	

PUD Master Plan

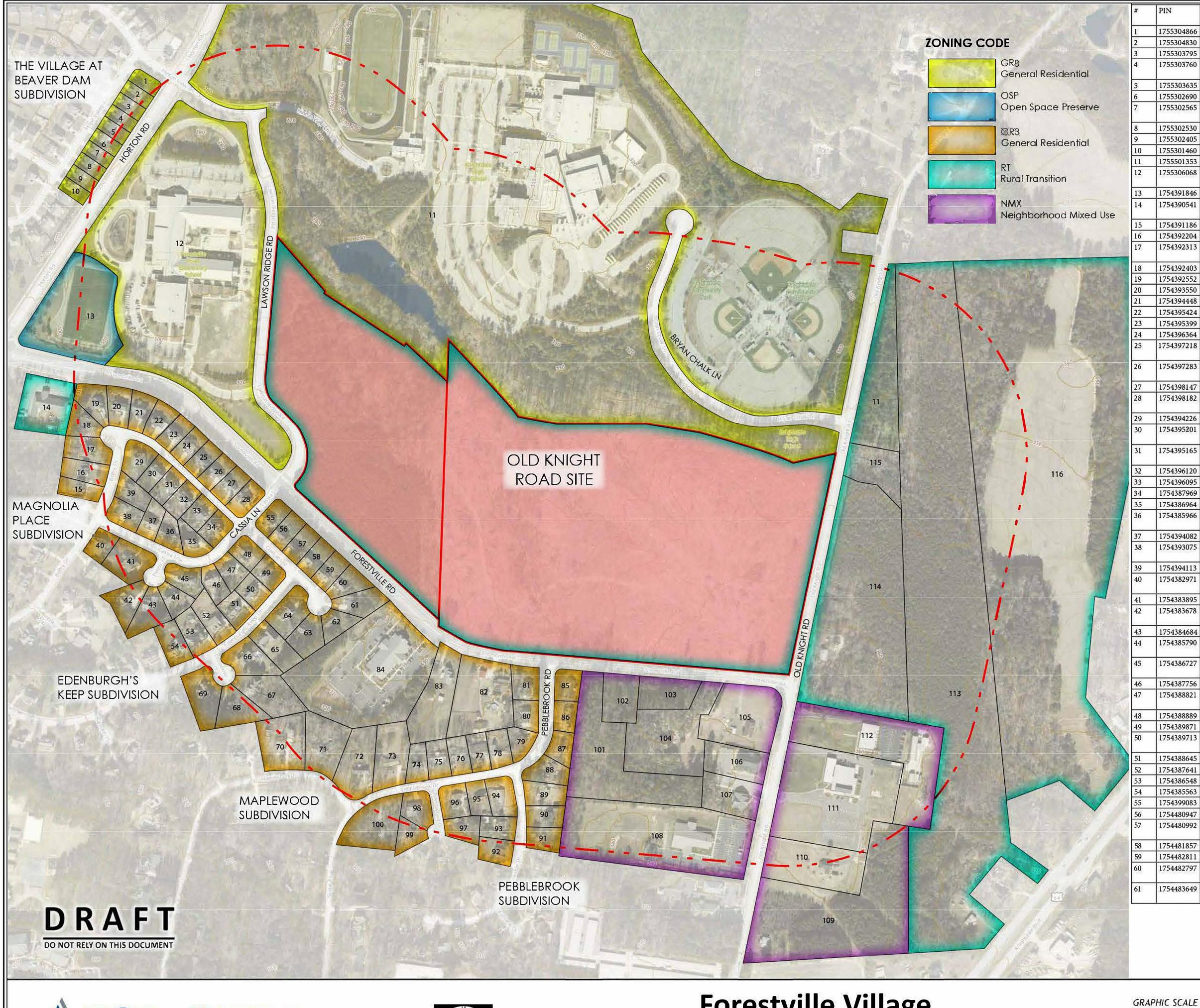




				DICTURE
NOTES:		L1 N	EARING 84°45'40" W	DISTANCE 73.40'
1. THE PROPERTY IS IN ZONE X, NOT IN THE 100 YR. FLOOD, FEMA FIRM MAP NO. 3720175400J PANEL 1754 AND FEMA 3720175500J PANEL 1755, EFFECTIVE DATE 5/2/2006.		L3 N	85°39'18" W 84°32'44" W	75.03' 48.29'
2. PROPERTY IS SUBJECT TO ALL EASEMENTS AND RESTRICTION 3. NO EVALUATION OF RIPARIAN, DRAINAGEWAY, OR WATERSHED		L5 N	84°54'47" W 83°53'07" W	50.27' 100.23'
PROVIDED FOR THE SUBJECT PROPERTY SURVEYED. ON-SIT WHERE CROSSING THE EXTERNAL PROJECT BOUNDARY, WER THE COURSE OF THE SURVEY. ADDITIONAL STREAMS TAKEN	E PONDS AND STREAMS, E FIELD LOCATED DURING	L7 N	82°44'28" W 76°07'56" W	99.46' 100.86'
WAKE COUNTY GIS. RIPARIAN BUFFERS MAY APPLY. 4. UNDERGROUND UTILITIES SHOWN WERE PAINTED/FLAGGED BY	NC ONE CALL (811)	L9 N	66°39'01" W 59°26'47" W	55.83' 34.06'
AND FIELD LOCATED BY ROBINSON & PLANTE, PC DURING NO PAINTMARKS OR FLAGS WERE FOUND ALONG LAWSON R SKETCH FROM CITY OF RALEIGH WATER SHOWS A WATERLIN	IDGE ROAD. PER PROVIDED	L11 N	54°55'23" W 01°57'35" E 42°51'23" E	<u>49.92'</u> <u>60.74'</u> 4.14'
SIDE SHOULDER OF FORESTVILLE RD. AND IN THE PAVED F ADDITIONAL UNDERGROUND UTILITIES MAY EXIST. 5. SUGGS PROPERTY IS IN WAKE COUNTY AND FALLS UNDER 1		L13 S	33'33'50" W 33'23'56" E	<u>6.81'</u> <u>12.28'</u>
PLANNING JURISDICTION. TLA#9 IS IN THE TOWN OF KNIGH 6. TOWN OF KNIGHTDALE VARIABLE WIDTH PERMANENT SANITAR	DALE CORPORATE LIMITS. Y SEWER EASEMENT SHOWN	L15 S	70°25'25" E 38°58'06" E	25.42' 33.44'
ON B.M. 2004, PG. 1044–1046 IS NOT TIED DOWN AND I RECORDED MAP SHOWS THE EASEMENT RUNNING ALONG TI TLA#9 IN THE AREA OF THE EXISTING SEWER MANHOLES.		L17 S	30°04'05" E 67°33'35" E	<u>31.36'</u> 21.48'
RECORDED MAP REFERENCES UNRECORDED MCKIM AND CR ROBINSON & PLANTE, PC HAS REQUESTED THE UNRECORD ROBINSON & PLANTE, PC HAS NOT RECEIVED THE MAP FF	ED MAP FROM MCKIM & CREED.	L19 S	23*30'57" E 82*06'48" E	<u>30.28'</u> 37.03'
7. TOWN OF KNIGHTDALE CORPORATE LIMIT LINE TAKEN FROM		L21 S	<u>32°15'29" E</u> 52°31'43" E	<u>33.52'</u> 19.82'
		L23 N	87'09'33" E 64'23'05" E	14.98' 42.89'
		L25 S	12°14'52" E 85°08'23" E	7.87' 8.31'
			50°25'52" E 37°44'40" E	13.72' 12.13'
			58°20'27" E 61°53'46" E	<u>12.27'</u> 39.25'
		L32 S	78°42'41" E 19°30'48" E	<u>15.12'</u> 12.07'
		L34 N	52°14'17" E 74°02'38" E	<u>15.42'</u> <u>14.77'</u>
* /		L36 S	61°18'27" E 69°31'02" E	<u> </u>
		L38 S	82*41'42" E 84*25'02" E	20.89' 41.56'
		L40 S	65°18'56" E 64°31'56" E 77°22'35" E	13.48' 21.14'
	1	L42 S	77*22'35" E 78*41'27" E 85*01'50" E	18.70' 18.30' 44.92'
BRYAN CHALK LANE	A labeled and the second secon	L44 S	85'01'50" E 69'28'01" E 84'27'42" E	<u>44.92</u> 21.95' 26.16'
	F	L46 S	84 27 42 E 30°25'49" E 87°20'37" E	<u> </u>
B.M. 2003, PG. 401-406	ŇI	L48 N	76°27′50″ E 16°44′27″ E	10.52' 14.22'
POSSIBLE BC	Ņ	L50 N	66*57'48" E 36*03'28" E	<u>23.11'</u> 15.36'
	S, JR. (5001) 206 (5001)	L52 N L53 N	25°51'39" E 66°41'14" E	8.97' 7.14'
L79 480 5000 18752 18753 0.8 14920, PG L79 480 9.1 1754.07-69		L54 S L55 S	49°04'00" E 39°16'01" E	14.21' 23.42'
Mare country () 1 180 195 5 5 9 98 Pin 1754.07-69	N NORTH NA BR GPS (VF (7/17/18 COMBINED	L57 N	66°19'06" E 83°39'29" E	21.56' 9.95'
LB6 LB1 SUB	N.C. GRID N. GRID TE BY A.C. CORS B DMED 12/11 0.999908 CO	L59 N	43°54'54" E 85°58'50" E	10.43' 16.56'
	C RID C RID C RID C C RID C C RID C C RID C C RID C RI	L61 N	70°55'03" E 69°54'10" E	35.31' 14.68'
	\	L63 N	73°42'31" E 78°33'14" E 73°43'32" E	18.65' 11.55' 15.17'
		L65 N	83°19'38" E 68°27'55" E	15.26' 15.83'
48 - 48 - 48 - 48 - 48 - 48 - 48 - 48 -	\setminus	L67 N	89'30'23" E 50'32'55" E	20.22' 10.48'
		L69 S	85°35'08" E 54°56'31" E	16.58' 24.81'
AREA IN R/W		L71 N L72 N	81°08'54" E 53°19'08" E	<u>39.49'</u> 13.72'
		L74 S	70°26'06" E 46°02'19" E	<u>11.02'</u> 27.77'
t PP		L76 S	66°50'35" E 48°45'22" E	32.52' 36.14'
A A A A A A A A A A A A A A A A A A A		L78 S	68*17'05" E 88*29'53" E	13.69' 8.30'
R DIGFOM		L80 S	85*52'51 <u>"</u> E 68*43'36" E	50.20' 43.92'
BELLSOUTH		L82 S	41'33'47" E 65'00'47" E	21.02' 7.78'
		L84 S	40°27'30" E 46°30'41" E	11.52' 30.33'
BESSIE K. WATSON HEIRS BESSIE K. WATSON HEIRS BESSIE K. WATSON HEIRS W.B. 00-E-1658		L86 N	89°41'53" E 83°35'26" E 69°20'59" E	10.80' 37.59' 23.02'
D.B. 892, PG.76 B.M. 1928, PG. 114 PIN 1754.07-68-4651	LEGEND	L88 S	76°24'10" E 34°58'31" E	<u>19.12'</u> 15.70'
D.B. 892, PG.76 B.M. 1928, PG. 114 PIN 1754.07-68-4651)–CALCULATED POINT TS)–GAS TEST STATION DB)–TOP OF BANK	L90 S	63°22'49" E 79°00'59" E	<u>16.14'</u> 9.67'
	OP)-EDGE OF PAVEMENT ES)-FLARED END SECTION B)-PHONE BOX	L92 S	84°04'46" E 53°18'58" E	17.40' 15.94'
	D)-FRAFFIC SIGN P)-POWER POLE D)-GRAVEL DRIVE	L94 N L95 N	89°55'41" E 38°15'27" E	16.21' 27.79'
	W)—GUY WIRE HPL)—OVERHEAD POWER LINE	L97 S	68°45'38" E 89°41'32" E	42.76' 26.98'
	CP)-REINFORCED CONCRETE PIPE GFOM)-UNDERGROUND FIBER OPTIC N MP)-CORRIGATED METAL PIPE		77°18'38" E 11°31'40" W	5.52' 50.06'
	H)-FIRE HYDRANT V)-WATER VALVE LD)-CENTERLINE DITCH	L101 S	11°56'53" W 12°06'03" W	50.04' 50.47'
	C)-BACK OF CURB	L103 S	11°36'43" W 11°31'40" W 11°56'53" W	40.34' 50.14' 50.19'
	MH)-STORM MANHOLE F)-NAIL FOUND	L105 S	12.06'03" W 12.06'03" W 11.36'43" W	50.38' 67.05'
Z6' L3 L2 L1 D NAD 83(2001) NC. GRD COORDS. CO -TS TS L0 NSC. 6710 - 6748,360.49 KE-24,156,240.39 (If	I)-DROP INLET SW)-CONCRETE SIDEWALK IF)-IRON PIPE FOUND	L107 N	84°45'40" W 85°39'18" W	100.00' 75.08'
54 L109 L108 V107 CB	BS)—REBAR SET BF)—REBAR FOUND P)—CALCULATED POINT	L109 N	84°32'44" W 84°54'47" W	48.55' 50.28'
OHPE OHPE CAN THE CONTROL OF THE CON	MEDIAN)-CONCRETE MEDIAN WALL)-HEADWALL B)-CATCH BASIN	L111 N L112 N	83°53'07" W 82°44'28" W	100.83' 101.49'
	/S)-OFFSET VLT)-WATER VALVE VAULT HS)-DRILL HOLE SET	L114 N	76°07'56" W 66°39'01" W	105.08' 60.21'
B.M. 1987, PG. 599 UGCAB AW PP (D	CMF)-DISTURBED CONCRETE MONUME CE)-TITLE COMMITMENT EXCEPTION	L116 N	59°26'47" W 54°55'23" W	<u>37.14'</u> <u>31.53'</u> 57.25'
	V-UNDERGROUND WATERLINE G-UNDERGROUND GASLINE C-UNDERGROUND CABLE LINE	L118 S	48'35'57" W 78'28'29" E 01'57'35" E	57.25' 30.00' 60.81'
	-UNDERGROUND TELEPHONE LINE	L120 N	01°57'35" E	170.86'
PP CURVE DI		CHORD TAN		D BRG
	38'35" 435.57' 12.49' 39'45" 2950.00' 85.60'	12.49' 6.2 85.60' 42.	25' N 49 .80' N 47	*18'12" W *39'05" W
	37'53" 10050.00 110.75'	110.75' 55.	.38' N 47	*08'27" W *27'42" W
C6 0	14'31" 7450.00' 31.47'		73' N 47	*31'40" W *28'22" W
	3'35'03" 185.00' 92.29'		13' N 28	14'39" W 34'24" E 15'19" W
<u>C10</u> 3	*48'45" 175.00' 97.17'	95.92' 49.	.87' N 30	*15'19" W *17'19" W *30'32" W
BOUNDARY SURVEY	ROBINS	ON & I	PLANTE.	
SUGGS TRACT AND		LAND SURV C-268 970 TRINITY	/EYING	
TOWN OF KNIGHTDALE TLA#9 TRAC	·/	ALEIGH. NC	27607	950 0070
TOWNSHIP: ST. MATTHEWS COUNTY: WAKE	PHONE: (919) 8 SURVEY DATE: 9	59–6030	FAX: (919) SURVEYED	
STATE: NORTH CAROLINA	SCALE: 1"=120"		DRAWN BY	
			FILE: OKR	
ZONING: RT PIN: SEE ABO				



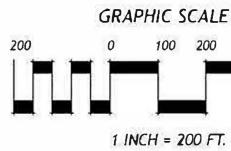
S:\RP1/2019 Projects (H)\HR37.401 - Forestville Road (Meritage)_HR37\Sheets\HR37-C1.1_EXST COND.dwg, EXST COND - ENV. SURVEY, sma



ESP Associates, Inc. 2200 Gateway Centre Blvd., Suite 216 Morrisville, NC 27560 919.678.1070 www.espassociates.com



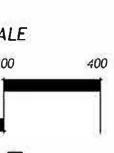
Forestville Village Adjacent Property Owners EXHIBIT FOR NOTIFICATION & NEIGHBORHOOD MEETING



FEBRUARY 10,2020 ESP Job #HR37

	Owner	Deed
866	DAVIS, KEYIJAH	Acres 0.2
830	EATON, CHAUNCEY X	0.18
795	HINTON, DAVID JR	0.18
760	BRANSOME, ALTONIA BRANSOME, JEVAR	0.18
635	ARAJ, CHRISTOPHER W	0.18
690	JEFFERS, LETITIA	0.18
565	DELPH, TIMOTHY JAMES DELPH, ELYSE NICOLE	0.18
530	HP NORTH CAROLINA I LLC	0.18
405	WALDON, SHARONDA	0.18
460 353	BAKER, TOMEKA WAKE CNTY BOARD OF EDUCATION	0.18
068	WAKE COUNTY BOARD OF EDUCA- TION	16.92
846	KNIGHTDALE TOWN OF	3.02
541	WOODRUFF, ELIZABETH DARE WOOD- RUFF, MICHAEL C	1.17
186	MCCALL, RICHARD J MCCALL, AMY J	0.35
204	CELIS, CARLOS	0.36
313	DIXON, ARVIN G DIXON, GWENDOLYN C	0.44
403	COX, NELLIE C	0.29
552 550	IH3 PROPERTY NORTH CAROLINA LP NARRON, RICHY H NARRON, RENA C	0.45
448	MCCOY, IRVING MCCOY, JOVANNA M	0.31
424	LAWRENCE, KAREN B	0.32
399	DAVIS, MATTHEW GLEN	0.28
364	MURCHISON, SIBYL	0.28
218	KENNEDY, CHRISTOPHER KENNEDY, EMMA	0.28
283	SANKER, MARK G SANKER, KIMBERLY L	0.28
147	GUO, XIN FU WANG, YAN LAN	0.28
182	HILLMAN, MARVIN HILLMAN, GAYLE ANNE	0.28
226	WHITLEY, MARVIN WHITLEY, LINDA M	0.42
201	NGUYEN, HUNG THANH NGO, TUYET HUE	0.28
165	MURPHREY, WENDY K MURPHREY, BRITT E	0.28
120	BYRD, BEN R BYRD, ANGELA B	0.28
095	FOX, GEORGE FOX, ANITA	0.28
095 969	FOX, GEORGE FOX, ANITA MYERS, HEIDI	0.28 0.28
095 969 964	FOX, GEORGE FOX, ANITA MYERS, HEIDI GALLO, CASEY GALLO, KATHY ROZIER, JOANN STAHL ROZIER, MI-	0.28
095 969 964 966	FOX, GEORGE FOX, ANITA MYERS, HEIDI GALLO, CASEY GALLO, KATHY	0.28 0.28 0.28
095 969 964 966 082	FOX, GEORGE FOX, ANITA MYERS, HEIDI GALLO, CASEY GALLO, KATHY ROZIER, JOANN STAHL ROZIER, MI- CAH MAURICE DAVIS, SCARLETTE BROWN, LYNN STEVEN BROWN, MARY	0.28 0.28 0.28 0.28
095 969 964 966 082 075	FOX, GEORGE FOX, ANITA MYERS, HEIDI GALLO, CASEY GALLO, KATHY ROZIER, JOANN STAHL ROZIER, MI- CAH MAURICE DAVIS, SCARLETTE	0.28 0.28 0.28 0.28 0.28 0.3
095 969 964 966 082 075 113	FOX, GEORGE FOX, ANITA MYERS, HEIDI GALLO, CASEY GALLO, KATHY ROZIER, JOANN STAHL ROZIER, MI- CAH MAURICE DAVIS, SCARLETTE BROWN, LYNN STEVEN BROWN, MARY CATHERINE SEELER, WILLIAM A SEELER, ERIKA R SOONTIENS, BRIAN JOHN SEVERO,	0.28 0.28 0.28 0.28 0.28 0.3 0.3
095 969 964 966 082 075 1113 971	FOX, GEORGE FOX, ANITA MYERS, HEIDI GALLO, CASEY GALLO, KATHY ROZIER, JOANN STAHL ROZIER, MI- CAH MAURICE DAVIS, SCARLETTE BROWN, LYNN STEVEN BROWN, MARY CATHERINE SEELER, WILLIAM A SEELER, ERIKA R SOONTIENS, BRIAN JOHN SEVERO, ELIANE	0.28 0.28 0.28 0.28 0.3 0.3 0.3 0.33 0.28
095 969 964 966 082 075 1113 971 895	FOX, GEORGE FOX, ANITA MYERS, HEIDI GALLO, CASEY GALLO, KATHY ROZIER, JOANN STAHL ROZIER, MI- CAH MAURICE DAVIS, SCARLETTE BROWN, LYNN STEVEN BROWN, MARY CATHERINE SEELER, WILLIAM A SEELER, ERIKA R SOONTIENS, BRIAN JOHN SEVERO, ELIANE SAMPLE, ROGER G SAMPLE, GOLDIE B GAYLE, CAMERON DAVID SNIPES,	0.28 0.28 0.28 0.28 0.3 0.3 0.3
095 969 964 966 082 075 1113 971 895 678	FOX, GEORGE FOX, ANITA MYERS, HEIDI GALLO, CASEY GALLO, KATHY ROZIER, JOANN STAHL ROZIER, MI- CAH MAURICE DAVIS, SCARLETTE BROWN, LYNN STEVEN BROWN, MARY CATHERINE SEELER, WILLIAM A SEELER, ERIKA R SOONTIENS, BRIAN JOHN SEVERO, ELIANE SAMPLE, ROGER G SAMPLE, GOLDIE B GAYLE, CAMERON DAVID SNIPES, KATHERINE ALEXANDER	0.28 0.28 0.28 0.28 0.3 0.3 0.3 0.33 0.28 0.61 0.44
095 969 964 966 082 075 113 971 895 678	FOX, GEORGE FOX, ANITA MYERS, HEIDI GALLO, CASEY GALLO, KATHY ROZIER, JOANN STAHL ROZIER, MI- CAH MAURICE DAVIS, SCARLETTE BROWN, LYNN STEVEN BROWN, MARY CATHERINE SEELER, WILLIAM A SEELER, ERIKA R SOONTIENS, BRIAN JOHN SEVERO, ELIANE SAMPLE, ROGER G SAMPLE, GOLDIE B GAYLE, CAMERON DAVID SNIPES, KATHERINE ALEXANDER ROUSE, PAMELA	0.28 0.28 0.28 0.28 0.3 0.3 0.3 0.3 0.33 0.28 0.61 0.44 0.38
095 969 964 966 082 075 113 971 895 678 678 678	FOX, GEORGE FOX, ANITA MYERS, HEIDI GALLO, CASEY GALLO, KATHY ROZIER, JOANN STAHL ROZIER, MI- CAH MAURICE DAVIS, SCARLETTE BROWN, LYNN STEVEN BROWN, MARY CATHERINE SEELER, WILLIAM A SEELER, ERIKA R SOONTIENS, BRIAN JOHN SEVERO, ELIANE SAMPLE, ROGER G SAMPLE, GOLDIE B GAYLE, CAMERON DAVID SNIPES, KATHERINE ALEXANDER ROUSE, PAMELA EBRON, MAHTSENTE WORKU EBRON, ANTHONY Q	0.28 0.28 0.28 0.28 0.3 0.3 0.3 0.3 0.33 0.28 0.61 0.44 0.38 0.28
095 969 964 966 082 075 113 971 895 678 678 678 678	FOX, GEORGE FOX, ANITA MYERS, HEIDI GALLO, CASEY GALLO, KATHY ROZIER, JOANN STAHL ROZIER, MI- CAH MAURICE DAVIS, SCARLETTE BROWN, LYNN STEVEN BROWN, MARY CATHERINE SEELER, WILLIAM A SEELER, ERIKA R SOONTIENS, BRIAN JOHN SEVERO, ELIANE SAMPLE, ROGER G SAMPLE, GOLDIE B GAYLE, CAMERON DAVID SNIPES, KATHERINE ALEXANDER ROUSE, PAMELA EBRON, MAHTSENTE WORKU EBRON, ANTHONY Q CONTRERAS, SANORO CONTRERAS, MARIA	0.28 0.28 0.28 0.28 0.3 0.3 0.3 0.3 0.33 0.28 0.61 0.44 0.38 0.28 0.35
095 969 964 966 082 075 113 971 895 678 684 790 727	FOX, GEORGE FOX, ANITA MYERS, HEIDI GALLO, CASEY GALLO, KATHY ROZIER, JOANN STAHL ROZIER, MI- CAH MAURICE DAVIS, SCARLETTE BROWN, LYNN STEVEN BROWN, MARY CATHERINE SEELER, WILLIAM A SEELER, ERIKA R SOONTIENS, BRIAN JOHN SEVERO, ELIANE SAMPLE, ROGER G SAMPLE, GOLDIE B GAYLE, CAMERON DAVID SNIPES, KATHERINE ALEXANDER ROUSE, PAMELA EBRON, MAHTSENTE WORKU EBRON, ANTHONY Q CONTRERAS, SANORO CONTRERAS, MARIA CANNON, THOMASINE L	0.28 0.28 0.28 0.28 0.3 0.3 0.3 0.3 0.33 0.28 0.61 0.44 0.38 0.28
095 969 964 966 082 075 113 971 895 678 684 790 727	FOX, GEORGE FOX, ANITA MYERS, HEIDI GALLO, CASEY GALLO, KATHY ROZIER, JOANN STAHL ROZIER, MI- CAH MAURICE DAVIS, SCARLETTE BROWN, LYNN STEVEN BROWN, MARY CATHERINE SEELER, WILLIAM A SEELER, ERIKA R SOONTIENS, BRIAN JOHN SEVERO, ELIANE SAMPLE, ROGER G SAMPLE, GOLDIE B GAYLE, CAMERON DAVID SNIPES, KATHERINE ALEXANDER ROUSE, PAMELA EBRON, MAHTSENTE WORKU EBRON, ANTHONY Q CONTRERAS, SANORO CONTRERAS, MARIA	0.28 0.28 0.28 0.28 0.3 0.3 0.3 0.3 0.3 0.28 0.61 0.44 0.38 0.28 0.35 0.28
095 969 964 966 082 075 113 971 895 678 678 678 678 678 678 790 727 756 821 889	FOX, GEORGE FOX, ANITA MYERS, HEIDI GALLO, CASEY GALLO, KATHY ROZIER, JOANN STAHL ROZIER, MI- CAH MAURICE DAVIS, SCARLETTE BROWN, LYNN STEVEN BROWN, MARY CATHERINE SEELER, WILLIAM A SEELER, ERIKA R SOONTIENS, BRIAN JOHN SEVERO, ELIANE SAMPLE, ROGER G SAMPLE, GOLDIE B GAYLE, CAMERON DAVID SNIPES, KATHERINE ALEXANDER ROUSE, PAMELA EBRON, MAHTSENTE WORKU EBRON, ANTHONY Q CONTRERAS, SANORO CONTRERAS, MARIA CANNON, THOMASINE L STEPHENS, TYRON L STEPHENS, YOSARAH I IRGENS, JAMES C IRGENS, DEBORAH L	0.28 0.28 0.28 0.28 0.3 0.3 0.3 0.3 0.3 0.3 0.28 0.44 0.38 0.28 0.35 0.28 0.28 0.28
095 969 964 966 082 075 113 971 895 678 678 678 678 678 790 727 756 821 889 889 871	FOX, GEORGE FOX, ANITA MYERS, HEIDI GALLO, CASEY GALLO, KATHY ROZIER, JOANN STAHL ROZIER, MI- CAH MAURICE DAVIS, SCARLETTE BROWN, LYNN STEVEN BROWN, MARY CATHERINE SEELER, WILLIAM A SEELER, ERIKA R SOONTIENS, BRIAN JOHN SEVERO, ELIANE SAMPLE, ROGER G SAMPLE, GOLDIE B GAYLE, CAMERON DAVID SNIPES, KATHERINE ALEXANDER ROUSE, PAMELA EBRON, MAHTSENTE WORKU EBRON, ANTHONY Q CONTRERAS, SANORO CONTRERAS, MARIA CANNON, THOMASINE L STEPHENS, TYRON L STEPHENS, YOSARAH I IRGENS, JAMES C IRGENS, DEBORAH L NAKHLE, ZIAD M	0.28 0.28 0.28 0.28 0.3 0.3 0.3 0.3 0.3 0.28 0.44 0.38 0.28 0.28 0.28 0.28 0.28 0.28
095 969 964 966 082 075 113 971 895 678 678 678 678 678 790 727 756 821 756 821 889 871 713	FOX, GEORGE FOX, ANITA MYERS, HEIDI GALLO, CASEY GALLO, KATHY ROZIER, JOANN STAHL ROZIER, MI- CAH MAURICE DAVIS, SCARLETTE BROWN, LYNN STEVEN BROWN, MARY CATHERINE SEELER, WILLIAM A SEELER, ERIKA R SOONTIENS, BRIAN JOHN SEVERO, ELIANE SAMPLE, ROGER G SAMPLE, GOLDIE B GAYLE, CAMERON DAVID SNIPES, KATHERINE ALEXANDER ROUSE, PAMELA EBRON, MAHTSENTE WORKU EBRON, ANTHONY Q CONTRERAS, SANORO CONTRERAS, MARIA CANNON, THOMASINE L STEPHENS, TYRON L STEPHENS, YOSARAH I IRGENS, JAMES C IRGENS, DEBORAH L NAKHLE, ZIAD M ELLIS, GREGORY L TRUSTEE ELLIS RESI- DENCE TRUST	0.28 0.28 0.28 0.28 0.3 0.3 0.3 0.3 0.3 0.28 0.44 0.38 0.28 0.28 0.28 0.28 0.28 0.28 0.28
095 969 964 966 082 075 113 971 895 678 678 678 678 790 727 756 821 756 821 889 871 713	FOX, GEORGE FOX, ANITA MYERS, HEIDI GALLO, CASEY GALLO, KATHY ROZIER, JOANN STAHL ROZIER, MI- CAH MAURICE DAVIS, SCARLETTE BROWN, LYNN STEVEN BROWN, MARY CATHERINE SEELER, WILLIAM A SEELER, ERIKA R SOONTIENS, BRIAN JOHN SEVERO, ELIANE SAMPLE, ROGER G SAMPLE, GOLDIE B GAYLE, CAMERON DAVID SNIPES, KATHERINE ALEXANDER ROUSE, PAMELA EBRON, MAHTSENTE WORKU EBRON, ANTHONY Q CONTRERAS, SANORO CONTRERAS, MARIA CANNON, THOMASINE L STEPHENS, TYRON L STEPHENS, YOSARAH I IRGENS, JAMES C IRGENS, DEBORAH L NAKHLE, ZIAD M ELLIS, GREGORY L TRUSTEE ELLIS RESI- DENCE TRUST REISS, KEITH JACKSON	0.28 0.28 0.28 0.28 0.3 0.3 0.3 0.3 0.3 0.28 0.44 0.38 0.28 0.28 0.28 0.28 0.28 0.28 0.28 0.2
095 969 964 966 082 075 113 971 895 678 678 678 678 790 727 727 756 821 790 727 756 821 713 645 641	FOX, GEORGE FOX, ANITA MYERS, HEIDI GALLO, CASEY GALLO, KATHY ROZIER, JOANN STAHL ROZIER, MI- CAH MAURICE DAVIS, SCARLETTE BROWN, LYNN STEVEN BROWN, MARY CATHERINE SEELER, WILLIAM A SEELER, ERIKA R SOONTIENS, BRIAN JOHN SEVERO, ELIANE SAMPLE, ROGER G SAMPLE, GOLDIE B GAYLE, CAMERON DAVID SNIPES, KATHERINE ALEXANDER ROUSE, PAMELA EBRON, MAHTSENTE WORKU EBRON, ANTHONY Q CONTRERAS, SANORO CONTRERAS, MARIA CANNON, THOMASINE L STEPHENS, TYRON L STEPHENS, YOSARAH I IRGENS, JAMES C IRGENS, DEBORAH L NAKHLE, ZIAD M ELLIS, GREGORY L TRUSTEE ELLIS RESI- DENCE TRUST REISS, KEITH JACKSON	0.28 0.28 0.28 0.28 0.3 0.3 0.3 0.3 0.3 0.3 0.28 0.4 0.35 0.28 0.28 0.28 0.28 0.28 0.28 0.28 0.28
095 969 964 966 082 075 113 971 895 678 678 678 678 678 727 756 821 727 756 821 727 756 821 727 756 821 727 756 821 727 756 821 727 756 821 727 756 821 727	FOX, GEORGE FOX, ANITA MYERS, HEIDI GALLO, CASEY GALLO, KATHY ROZIER, JOANN STAHL ROZIER, MI- CAH MAURICE DAVIS, SCARLETTE BROWN, LYNN STEVEN BROWN, MARY CATHERINE SEELER, WILLIAM A SEELER, ERIKA R SOONTIENS, BRIAN JOHN SEVERO, ELIANE SAMPLE, ROGER G SAMPLE, GOLDIE B GAYLE, CAMERON DAVID SNIPES, KATHERINE ALEXANDER ROUSE, PAMELA EBRON, MAHTSENTE WORKU EBRON, ANTHONY Q CONTRERAS, SANORO CONTRERAS, MARIA CANNON, THOMASINE L STEPHENS, TYRON L STEPHENS, YOSARAH I IRGENS, JAMES C IRGENS, DEBORAH L NAKHLE, ZIAD M ELLIS, GREGORY L TRUSTEE ELLIS RESI- DENCE TRUST REISS, KEITH JACKSON	0.28 0.28 0.28 0.28 0.3 0.3 0.3 0.3 0.3 0.28 0.44 0.38 0.28 0.28 0.28 0.28 0.28 0.28 0.28 0.2
095 969 964 966 082 075 113 971 895 678 678 678 678 790 727 756 821 727 756 821 727 756 821 727 756 821 713 645 641 548 563	FOX, GEORGE FOX, ANITA MYERS, HEIDI GALLO, CASEY GALLO, KATHY ROZIER, JOANN STAHL ROZIER, MI- CAH MAURICE DAVIS, SCARLETTE BROWN, LYNN STEVEN BROWN, MARY CATHERINE SEELER, WILLIAM A SEELER, ERIKA R SOONTIENS, BRIAN JOHN SEVERO, ELIANE SAMPLE, ROGER G SAMPLE, GOLDIE B GAYLE, CAMERON DAVID SNIPES, KATHERINE ALEXANDER ROUSE, PAMELA EBRON, MAHTSENTE WORKU EBRON, ANTHONY Q CONTRERAS, SANORO CONTRERAS, MARIA CANNON, THOMASINE L STEPHENS, TYRON L STEPHENS, YOSARAH I IRGENS, JAMES C IRGENS, DEBORAH L NAKHLE, ZIAD M ELLIS, GREGORY L TRUSTEE ELLIS RESI- DENCE TRUST REISS, KEITH JACKSON WARD, JESSE B WARD, BRIDGETT G CAMERON, ROBERT	0.28 0.28 0.28 0.28 0.3 0.3 0.3 0.3 0.3 0.3 0.28 0.44 0.38 0.28 0.28 0.28 0.28 0.28 0.28 0.28 0.2
095 969 964 966 082 075 113 971 895 678 678 678 678 770 727 756 821 727 756 821 727 756 821 727 756 821 727 756 821 713 645 641 548 563 083 947	FOX, GEORGE FOX, ANITA MYERS, HEIDI GALLO, CASEY GALLO, KATHY ROZIER, JOANN STAHL ROZIER, MI- CAH MAURICE DAVIS, SCARLETTE BROWN, LYNN STEVEN BROWN, MARY CATHERINE SEELER, WILLIAM A SEELER, ERIKA R SOONTIENS, BRIAN JOHN SEVERO, ELIANE SAMPLE, ROGER G SAMPLE, GOLDIE B GAYLE, CAMERON DAVID SNIPES, KATHERINE ALEXANDER ROUSE, PAMELA EBRON, MAHTSENTE WORKU EBRON, ANTHONY Q CONTRERAS, SANORO CONTRERAS, MARIA CANNON, THOMASINE L STEPHENS, TYRON L STEPHENS, YOSARAH I IRGENS, JAMES C IRGENS, DEBORAH L NAKHLE, ZIAD M ELLIS, GREGORY L TRUSTEE ELLIS RESI- DENCE TRUST REISS, KEITH JACKSON WARD, JESSE B WARD, BRIDGETT G CAMERON, ROBERT BURT; JENNIFER G BURT, EDWARD W LATHON, SAMUEL A DAVIS, JOSEPH B CARROLL, BETH	0.28 0.28 0.28 0.28 0.3 0.3 0.3 0.3 0.3 0.3 0.28 0.44 0.38 0.28 0.28 0.28 0.28 0.28 0.28 0.28 0.2
095 969 964 966 082 075 113 971 895 678 678 678 678 770 727 756 821 727 756 821 727 756 821 727 756 821 727 756 821 713 645 641 548 563 083 947	FOX, GEORGE FOX, ANITA MYERS, HEIDI GALLO, CASEY GALLO, KATHY ROZIER, JOANN STAHL ROZIER, MI- CAH MAURICE DAVIS, SCARLETTE BROWN, LYNN STEVEN BROWN, MARY CATHERINE SEELER, WILLIAM A SEELER, ERIKA R SOONTIENS, BRIAN JOHN SEVERO, ELIANE SAMPLE, ROGER G SAMPLE, GOLDIE B GAYLE, CAMERON DAVID SNIPES, KATHERINE ALEXANDER ROUSE, PAMELA EBRON, MAHTSENTE WORKU EBRON, ANTHONY Q CONTRERAS, SANORO CONTRERAS, MARIA CANNON, THOMASINE L STEPHENS, TYRON L STEPHENS, YOSARAH I IRGENS, JAMES C IRGENS, DEBORAH L NAKHLE, ZIAD M ELLIS, GREGORY L TRUSTEE ELLIS RESI- DENCE TRUST REISS, KEITH JACKSON WARD, JESSE B WARD, BRIDGETT G CAMERON, ROBERT BURT, JENNIFER G BURT, EDWARD W LATHON, SAMUEL A	0.28 0.28 0.28 0.28 0.3 0.3 0.3 0.3 0.3 0.3 0.28 0.44 0.38 0.28 0.28 0.28 0.28 0.28 0.28 0.28 0.2
095 969 964 966 082 075 113 971 895 678 678 678 678 678 770 727 756 889 7727 756 889 7727 756 889 7727 756 889 773 756 889 971 756 889 773 756 889 773 756 889 773 756 889 773 756 889 773 756 889 773 756 889 773 756 889 773 756 889 773 756 889 773 756 889 773 756 889 773 756 889 773 756 889 773 756 887 775 756 821 775 756 821 775 756 821 775 756 821 775 756 821 775 756 821 775 756 821 775 756 821 775 756 821 775 756 821 775 756 821 775 756 821 775 756 821 775 756 889 773 756 889 773 756 889 871 775 875 889 773 775 889 773 775 875 877 775 877 775 756 821 773 875 877 777 775 877 777 775 877 777 775 877 777 7	FOX, GEORGE FOX, ANITA MYERS, HEIDI GALLO, CASEY GALLO, KATHY ROZIER, JOANN STAHL ROZIER, MI- CAH MAURICE DAVIS, SCARLETTE BROWN, LYNN STEVEN BROWN, MARY CATHERINE SEELER, WILLIAM A SEELER, ERIKA R SOONTIENS, BRIAN JOHN SEVERO, ELIANE SAMPLE, ROGER G SAMPLE, GOLDIE B GAYLE, CAMERON DAVID SNIPES, KATHERINE ALEXANDER ROUSE, PAMELA EBRON, MAHTSENTE WORKU EBRON, ANTHONY Q CONTRERAS, SANORO CONTRERAS, MARIA CANNON, THOMASINE L STEPHENS, TYRON L STEPHENS, YOSARAH I IRGENS, JAMES C IRGENS, DEBORAH L NAKHLE, ZIAD M ELLIS, GREGORY L TRUSTEE ELLIS RESI- DENCE TRUST REISS, KEITH JACKSON WARD, JESSE B WARD, BRIDGETT G CAMERON, ROBERT BURT, JENNIFER G BURT, EDWARD W LATHON, SAMUEL A DAVIS, JOSEPH B CARROLL, BETH HORTON, DONALD E JR HORTON,	0.28 0.28 0.28 0.28 0.3 0.3 0.3 0.3 0.3 0.3 0.28 0.4 0.44 0.38 0.28 0.28 0.28 0.28 0.28 0.28 0.28 0.2
095 969 964 966 082 075 113 971 895 678 678 678 678 678 678 678 678 727 756 821 727 756 821 727 756 821 727 756 821 727 756 821 713 645 641 548 563 083 947 992 857 811	FOX, GEORGE FOX, ANITA MYERS, HEIDI GALLO, CASEY GALLO, KATHY ROZIER, JOANN STAHL ROZIER, MI- CAH MAURICE DAVIS, SCARLETTE BROWN, LYNN STEVEN BROWN, MARY CATHERINE SEELER, WILLIAM A SEELER, ERIKA R SOONTIENS, BRIAN JOHN SEVERO, ELIANE SAMPLE, ROGER G SAMPLE, GOLDIE B GAYLE, CAMERON DAVID SNIPES, KATHERINE ALEXANDER ROUSE, PAMELA EBRON, MAHTSENTE WORKU EBRON, ANTHONY Q CONTRERAS, SANORO CONTRERAS, MARIA CANNON, THOMASINE L STEPHENS, TYRON L STEPHENS, YOSARAH I IRGENS, JAMES C IRGENS, DEBORAH L NAKHLE, ZIAD M ELLIS, GREGORY L TRUSTEE ELLIS RESI- DENCE TRUST REISS, KEITH JACKSON WARD, JESSE B WARD, BRIDGETT G CAMERON, ROBERT BURT, JENNIFER G BURT, EDWARD W LATHON, SAMUEL A DAVIS, JOSEPH B CARROLL, BETH HORTON, DONALD E JR HORTON, MARION ELMLUND, PETER ELMLUND, LORI MOODY, MARGARET B	0.28 0.28 0.28 0.28 0.3 0.3 0.3 0.3 0.3 0.3 0.28 0.44 0.38 0.28 0.28 0.28 0.28 0.28 0.28 0.28 0.2
120 095 969 964 966 082 075 113 971 895 678 684 790 727 756 889 871 7727 756 889 871 713 645 641 548 563 083 947 9992 857 811 797 649	FOX, GEORGE FOX, ANITA MYERS, HEIDI GALLO, CASEY GALLO, KATHY ROZIER, JOANN STAHL ROZIER, MI- CAH MAURICE DAVIS, SCARLETTE BROWN, LYNN STEVEN BROWN, MARY CATHERINE SEELER, WILLIAM A SEELER, ERIKA R SOONTIENS, BRIAN JOHN SEVERO, ELIANE SAMPLE, ROGER G SAMPLE, GOLDIE B GAYLE, CAMERON DAVID SNIPES, KATHERINE ALEXANDER ROUSE, PAMELA EBRON, MAHTSENTE WORKU EBRON, ANTHONY Q CONTRERAS, SANORO CONTRERAS, MARIA CANNON, THOMASINE L STEPHENS, TYRON L STEPHENS, YOSARAH I IRGENS, JAMES C IRGENS, DEBORAH L NAKHLE, ZIAD M ELLIS, GREGORY L TRUSTEE ELLIS RESI- DENCE TRUST REISS, KEITH JACKSON WARD, JESSE B WARD, BRIDGETT G CAMERON, ROBERT BURT, JENNIFER G BURT, EDWARD W LATHON, SAMUEL A DAVIS, JOSEPH B CARROLL, BETH HORTON, DON ALD E JR HORTON, MARION ELMLUND, PETER ELMLUND, LORI MOODY, MARGARET B EDMUNDSON, ANTHONY EDMUND- SON, VICKI N	0.28 0.28 0.28 0.28 0.3 0.3 0.3 0.3 0.3 0.3 0.28 0.28 0.28 0.28 0.28 0.28 0.28 0.28

#	PIN	Owner	Deed Acres
62	1754482630	WILKES, TIMOTHY D WILKES, VANES- SA R	0.28
63	1754481524		0.4
64	1754480644	Contraction and the contraction of the	0.51
65	1754480500	CRIDER, NELSON E CRIDER, JOYCE T	0.49
66	1754388475	INTEMAN, CHRISTIAN SCOTT IN- TEMANN, SUE GARRETT	0.51
67	1754389332	KALAS PROPERTIES LLC	0.76
68	1754388236	COCHRAN, JOHN GREGORY	0.56
69 70	1754386392 1754480029	MEDLIN, KENNY R MEDLIN, DALE G HOWLETT, SUSAN J	0.68
71	1754482019	SCHAEFER, KIMBERLY HOMES, ERAS- MUS DANIEL	0.94
72 73	1754483052 1754484094		0.87 0.78
74	1754486001	MCLELLAN, ANTHONY H MCLELLAN, AGNES J	0.27
75	1754486093	SULLIVAN, DAVID SULLIVAN, REBEKAH G	0.28
76	1754487074	PARKER, FRANKLIN JR PARKER, SU- ZANNE G	0.28
77	1754488056		0.28
78	1754489047	DAVISON, ANTHONY THOMAS DAVI- SON, KATHRYN K	0.28
79	1754580039		0.28
80	1754580261	LITTLE, DARLENE M	0.29
81	1754580354	JOHNSON, GORDON JOHNSON, SHA- RON	0.39
82	1754488277	BUCK, R GLENN BUCK, JERRI C	1.75
83	1754486276	NOBLING, EDDIE LEE NOBLING, DON- NA WILSON	1.24
84	1754483460	CORP OF THE PRESIDING BISHOP OF THE CHRUCH OF JESUS CHRIST OF LATTER DAY SAINTS	5.23
85	1754582332	BROWN, WILLIAM D RIDSDALE, SUSAN V	0.35
86	1754582129	MOTLEY, CHARLES W III	0.29
87	1754582018	HARDEE, JERRY JAMES JR HARDEE, ME- GAN MAUREEN	0.31
88	1754571958	MCCONNELL, CHARLES J MCCON- NELL, MARCIA L	0.39
89	1754571838	PILARCZYK, JUSTIN PAGE WILLARD, SHELBY	0.39
90	1754571749	ORSETT, PAUL	0.36
91	1754571730		0.35
92	1754479635	APRIL DAWN	0.34
93	1754479734	DEBORAH C	0.33
94	1754479857	WILLOUGHBY, ELIZABETH M TRUSTEE & CELLINI, PATRICIA A TRUSTEE	0.37
95	1754478856	MORTON, THURLA N WATKINS	0.29
96	1/54477864	SHERMER, TIMOTHY SHERMER, JENNI- FER	0.31
97	1754477793	LOWDERMILK, HOYLE L JR	0.29
98	I	SANFORD, TRICIA C	0.33
99			0.28
100 101	Local and the second	WALL, OLLIE LOUIS JR WALL, ANNE J MALABYS CROSSROADS MISSIONARY	0.91
101		MALABYS CROSSROADS MISSIONARY BAPTIST CHURCH MALABYS CROSSROADS MISSIONARY	0.69
102		MALABIS CROSSROADS MISSIONART BAPTIST CHURCH MALABYS CROSSROADS MISSIONARY	0.09
104		BAPTIST CHURCH THIANI, JOSEPH	2.24
104	1754680117		1.66
106	i i	MINIK LLC	0.83
107 108	1754579836 1754576790		0.76 4.97
		BAPTIST CHURCH	
109	T	WATSON, BESSIE K HEIRS	5.47
110		CARRIAGE FUNERAL HOLDINGS INC	1.47
111 112	1754673866	CARRIAGE FUNERAL HOLDINGS INC	3.4
112	1754688714		27.82
	1754684651	WATSON, BESSIE K HEIRS	11.31
114	1		
114	1754695216	CYRUS, JOHNNY R JR	1





C1.2

Site Data

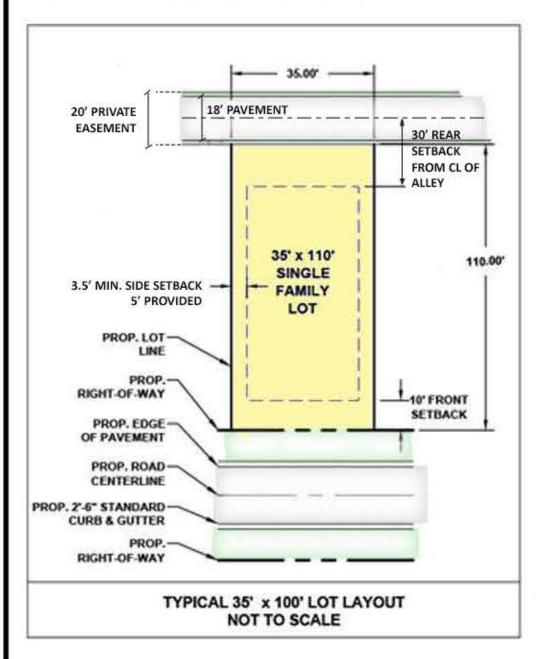
Single Family Lots:	86 Lots
Townhomes:	184 Units
Total:	270 Units
Density:	5.85 DU/AC

Parking: 92 Spaces **Required:** (0.5 Space/TH Unit)

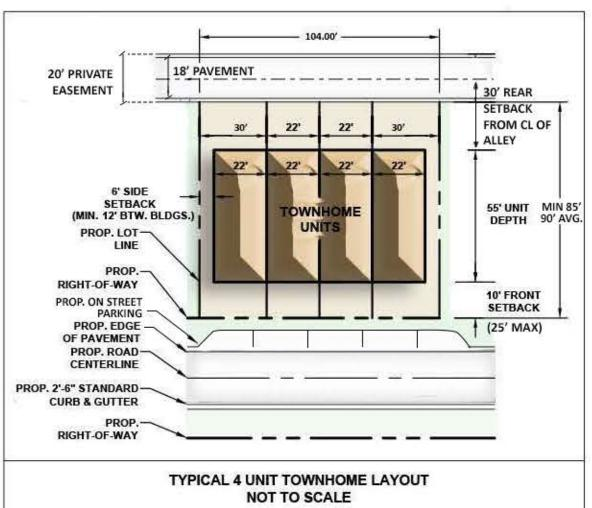
Proposed: 74 Spaces (80%) Internal Streets: 74 Spaces + Driveways (2 cars per unit): 368 Spaces = 442 Spaces 30 Spaces + Amenity Site:

Townhomes: 2 Required Spaces (garage) + 2 Driveway Spaces each.

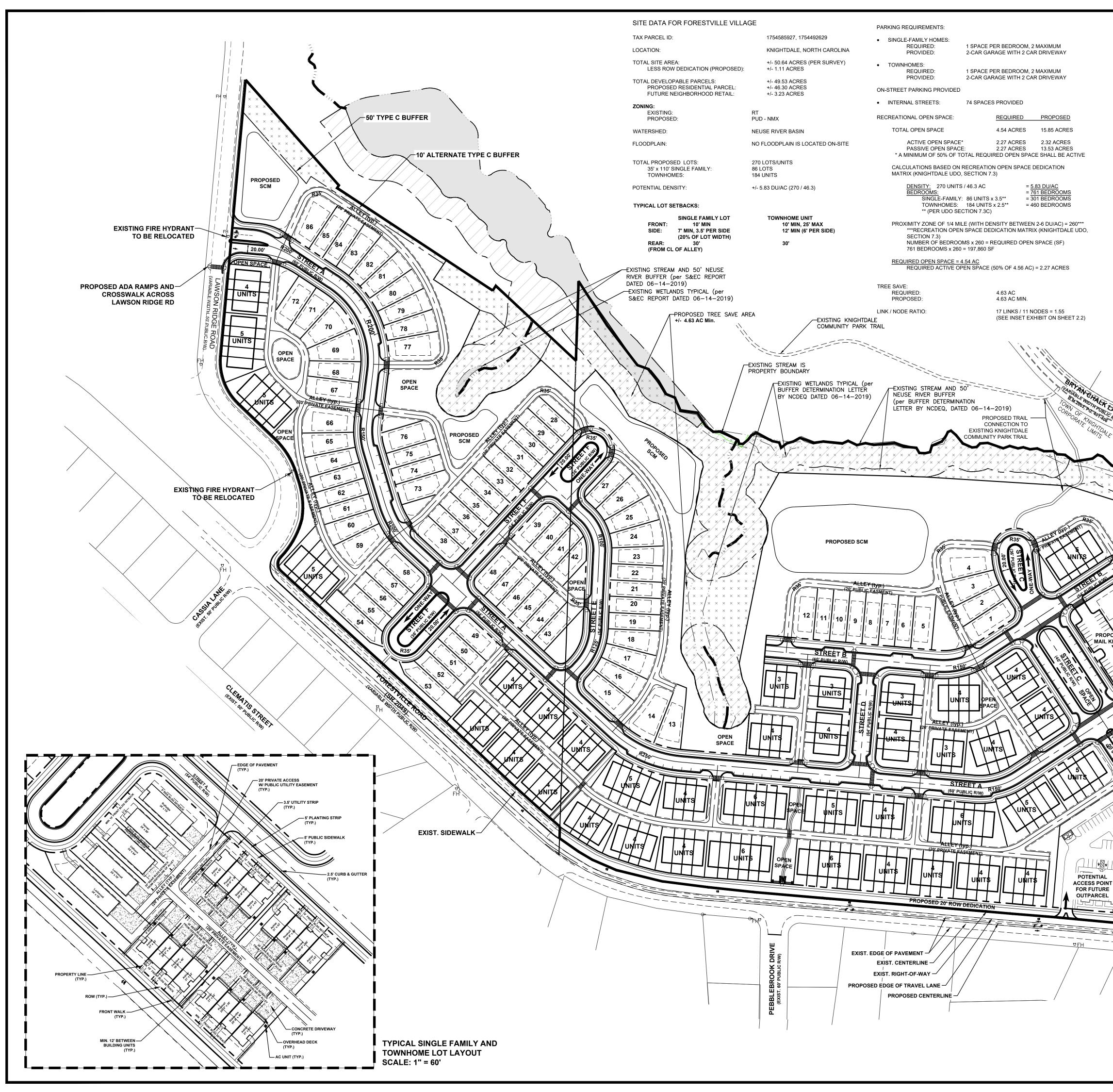
TYPICAL LOT LAYOUT - SINGLE-FAMILY



TYPICAL LOT LAYOUT - TOWNHOMES







GENERAL NOTES:

- 1. BASE INFORMATION PROVIDED BY A BOUNDARY SURVEY OF SUGGS TRACT AND TOWN OF KNIGHTDALE TLA#9 TRACT BY ROBINSON AND PLANTE, PC, LAND SURVEYING, DATED 9-19-2019 AND INFORMATION FROM WAKE COUNTY GIS DATA AND SHOULD BE VERIFIED FOR ACCURACY.
- 2. ALL SITE PLAN, ZONING AND WETLAND INFORMATION UTILIZED IN THE PREPARATION OF THIS PLAN IS CONSIDERED TO BE PRELIMINARY IN NATURE AND SUBJECT TO CHANGE AND FINAL VERIFICATION.
- 3. WAKE COUNTY INFORMATION FROM DEED BOOK 010873, PAGE 01556 ON 06/15/2004 AND PLAT #106457993. BOUNDARY INFORMATION FOR TOWN OF KNIGHTDALE OWNED PARCEL FROM BM 2004, PAGE 1046.

FLOODPLAIN INFORMATION:

FLOODPLAIN INFORMATION OBTAINED FROM FEMA FIRM PANEL 3720175500J & 3720175400J EFFECTIVE DATE OF STUDY 05/02/2006.

STREAM / WETLAND INFORMATION:

STREAM AND WETLAND INFORMATION IS BASED ON PRELIMINARY INFORMATION PROVIDED TO ESP BY A WETLAND SKETCH MAP BY S&EC, DATED 08-14-2019 AND WAKE GIS DATA (FOR PARCEL 1754-49-2629) AND A BUFFER DETERMINATION LETTER BY NCDEQ, DATED JUNE 14, 2019 (FOR PARCEL 1754-58-5927). FOR PURPOSES OF PREPARATION OF THIS PRELIMINARY SITE PLAN, ANY POTENTIAL WETLAND AREAS AND STREAM FEATURES DEPICTED ON THE PLAN ARE CONSIDERED TO BE PRELIMINARY IN NATURE AND APPROXIMATE IN LOCATION. THE FINAL LOT CONFIGURATION MAY NEED TO BE REVISED ONCE ALL AGENCIES APPROVE ON-SITE WETLANDS / STREAMS AND APPROPRIATE JURISDICTIONAL BOUNDARIES ARE SURVEYED AND VERIFIED WITH ACCEPTABLE LEVELS OF ACCURACY. UNIT LOSS MAY OCCUR.

ACCESS POINTS/DRIVEWAYS/STREETS

- 1. PROPOSED PROJECT SITE ENTRANCE LOCATIONS ARE CONSIDERED PRELIMINARY IN NATURE AND WILL REQUIRE
- VERIFICATION AND REVIEW BY NCDOT AND TOWN OF KNIGHTDALE FOR LOCATION, SPACING AND SIGHT DISTANCE. 2. ALL ROADWAYS AND STREET SYSTEMS ARE CONSIDERED TO BE PRELIMINARY AND WILL NEED TO BE VERIFIED FOR

TREE SAVE/NATURAL AREAS

TREE SAVE AND NATURAL AREAS ARE CONCEPTUAL AND PRELIMINARY. THE EXACT LOCATIONS OF THESE AREAS MAY CHANGE AS THE CLIENT FINALIZES DECISION REGARDING FINAL LAYOUT. PRODUCT ALLOCATION AND ALL OTHER SPATIALLY DEPENDENT PROJECT COMPONENTS SUCH AS STORMWATER AREAS, WETLAND AREAS, UTILITY FEATURES, AND BUFFERS, (AS APPLICABLE) FOR THIS PROJECT ARE BETTER DEFINED.

POTENTIAL STORMWATER QUALITY AREAS LOCATION OF PROPOSED SCM AREAS ARE CONCEPTUAL AND

PRELIMINARY AND STILL NEED TO BE DETERMINED. THE EXACT SIZE AND LOCATION OF THESE AREAS WILL CHANGE AS THE CLIENT FINALIZES DECISIONS REGARDING FINAL LAYOUT PRODUCT ALLOCATION, AND AS OTHER PROPOSED CHANGES TO THE PROJECT ARE BETTER DEFINED. LAYOUT AND UNIT COUNT SUBJECT TO CHANGE BASED ON FINAL ENGINEERING AND DESIGN OF STORMWATER AREAS.


PUBLIC INFORMATION: ESP ASSOCIATES IS NOT RESPONSIBLE FOR PLAN DEFICIENCIES CREATED BY INCORRECT, INCOMPLETE AND MISSING OR OUTDATED INFORMATION DERIVED FROM PUBLIC SOURCES

SUCH AS GIS PLANNING AND ZONING DEPARTMENTS.

SUFFICIENCY TO SATISFY OR EXCEED MINIMUM REQUIREMENTS ESTABLISHED IN THE KNIGHTDALE UDO AND APPLICABLE STANDARDS IDENTIFIED BY NCDOT. STREET CONNECTIONS ARE CONCEPTUAL AND MAY BE SUBJECT TO CHANGE BASED ON AGENCY INPUT AND REVIEW. -EXISTING WETLANDS (per BUFFER DETERMINATION LETTER BY NCDEQ DATED, 06-14-2019) _____, EXISTING STREAM AND-50' NEUSE RIVER BUFFER (per BUFFER DETERMINATION LETTER BY NCDEQ, DATED 06-14-2019) PROPOSED -EXISTING FIRE HYDRANT SCM TO BE RELOCATED -FUTURE SCM LOCATION CONCEPTUAL FOR OUTPARCEL AMENITY SITE +/- 0.94 ACRE PROPOSED MAIL KIOSK POTENTIAL ACCESS POINT FOR FUTURE OUTPARCEL -EXISTING FIRE HYDRANT TO BE RELOCATED CONCEPTUAL OUTPARCEL +/-3.23 ACRE (AFTER ROW DEDICATION) **DESIGN BY OTHERS** N -----**GRAPHIC SCALE**

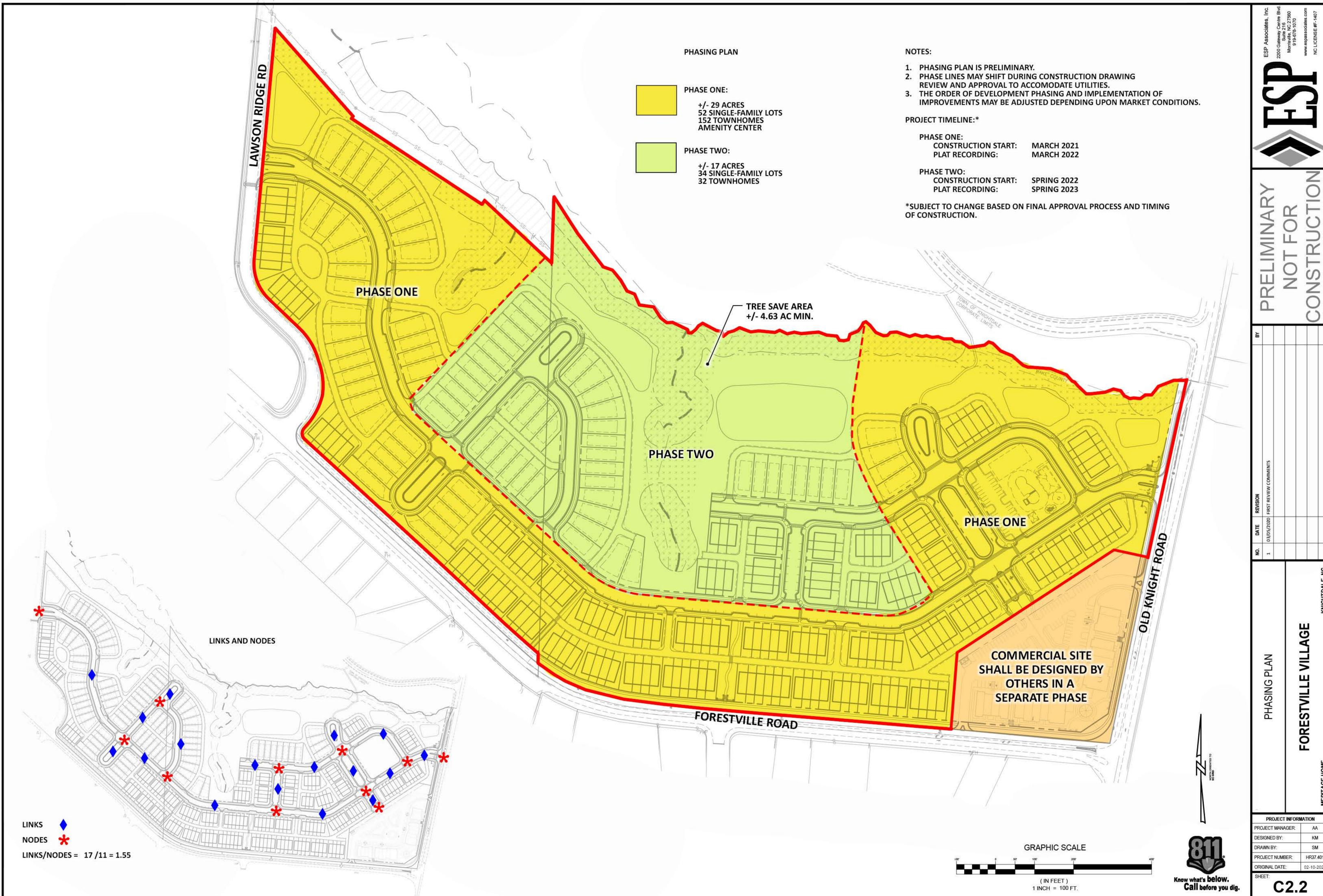
(IN FEET)

1 INCH = 100 FT.



Know what's below.

Call before you dig.



-

N

Z

KM

SM

HR37.401

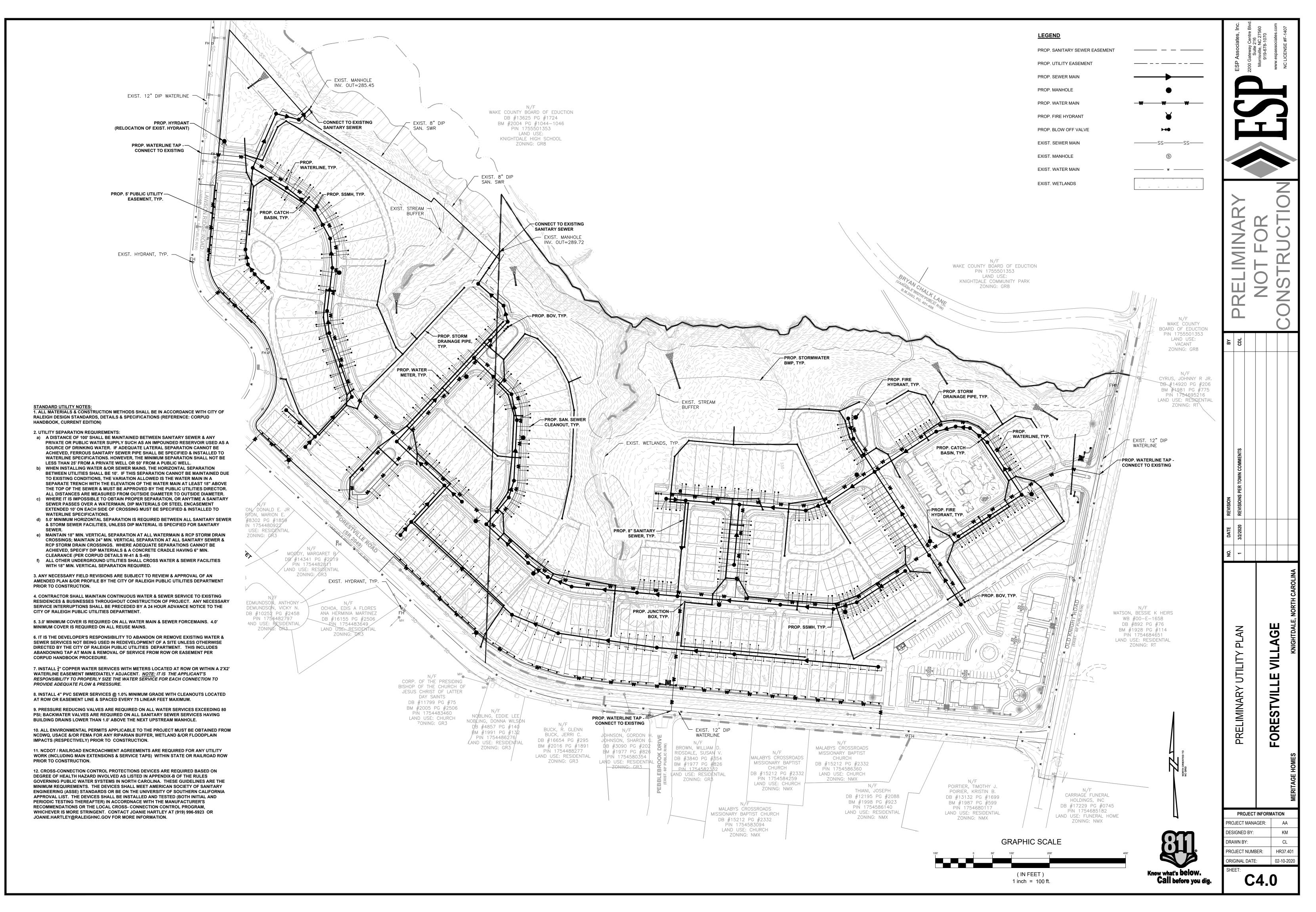
02-10-2

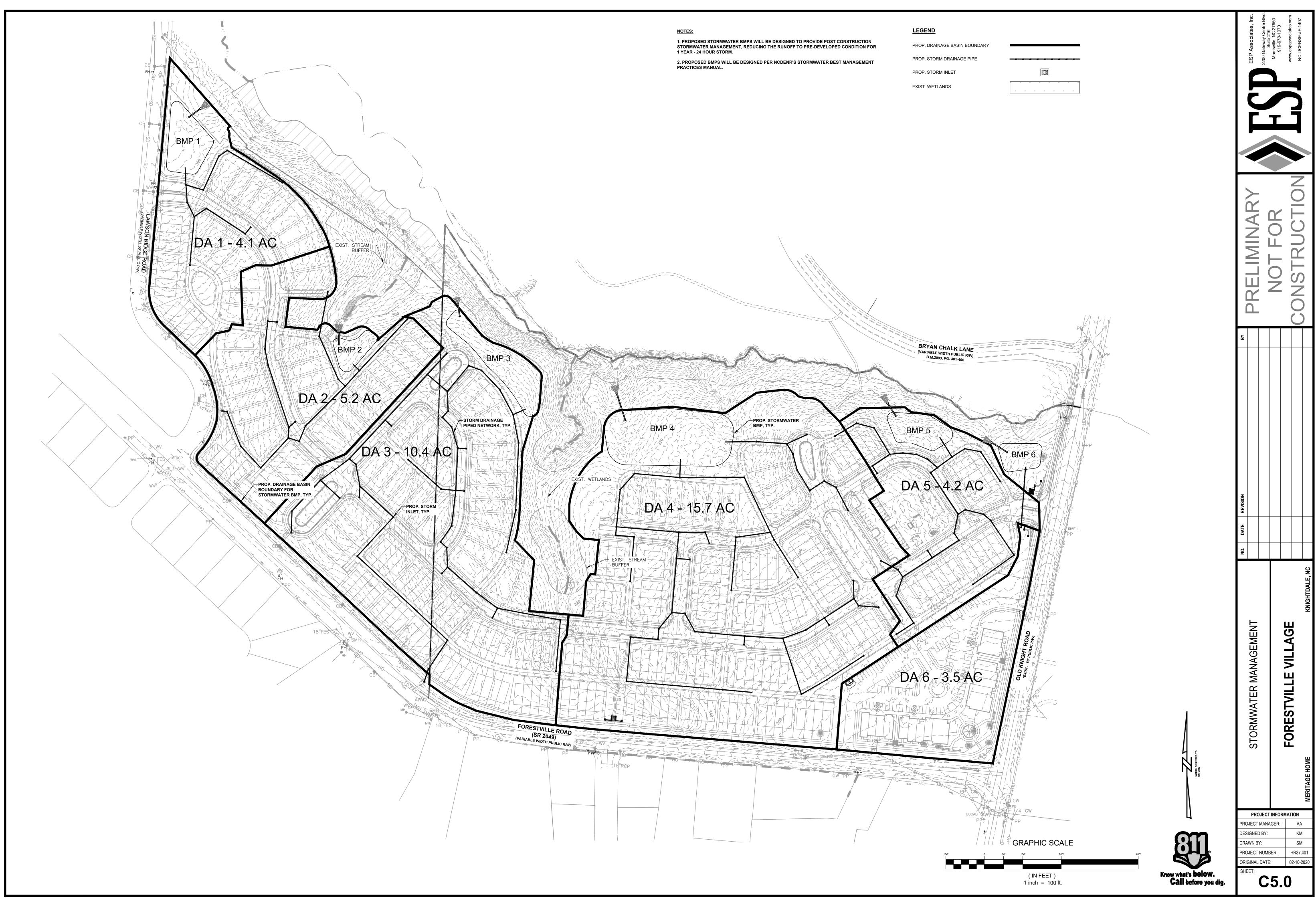


- movement intersection with stop control on the westbound approach of the driveway. One (1) ingress lane and one (1) egress lane shall be provided at the side entrance.
- 3. Forestville Road and future commercial entrance improvements shall include a right-in / right-out intersection with stop control on the southbound approach of the driveway. One (1) ingress lane and one (1) egress lane shall be provided. A westbound right-turn lane on Forestville Road with a minimum of 50 feet of full width storage and appropriate taper shall be provided.
- include a full movement intersection with stop control on the eastbound approach of the driveway. One (1) ingress lane and one (1) egress lane shall be provided. A southbound right-turn lane on Old Knight Road with a minimum of 50 feet of full width storage and appropriate taper shall be provided.
- movement intersection with stop control on the eastbound approach of the driveway. One (1) ingress lane and one (1) egress lane shall be provided. A southbound right-turn lane and a northbound left-turn lane on Old Knight Road with a minimum of 50 and 100 feet of full width storage and



P1/2019 Projects (H)HR37.401 - Forestville Road (Meritage), HR37/Sheets/HR37-C3.1_SIGN.dwg, SIGNAGE_MATERIAL, sm





19 Projects (H)HR37.401 - Forestville Road (Meritage), HR37/Sheets/HR37-C6.0_OPENSPACE.DWG, OPENSPACE

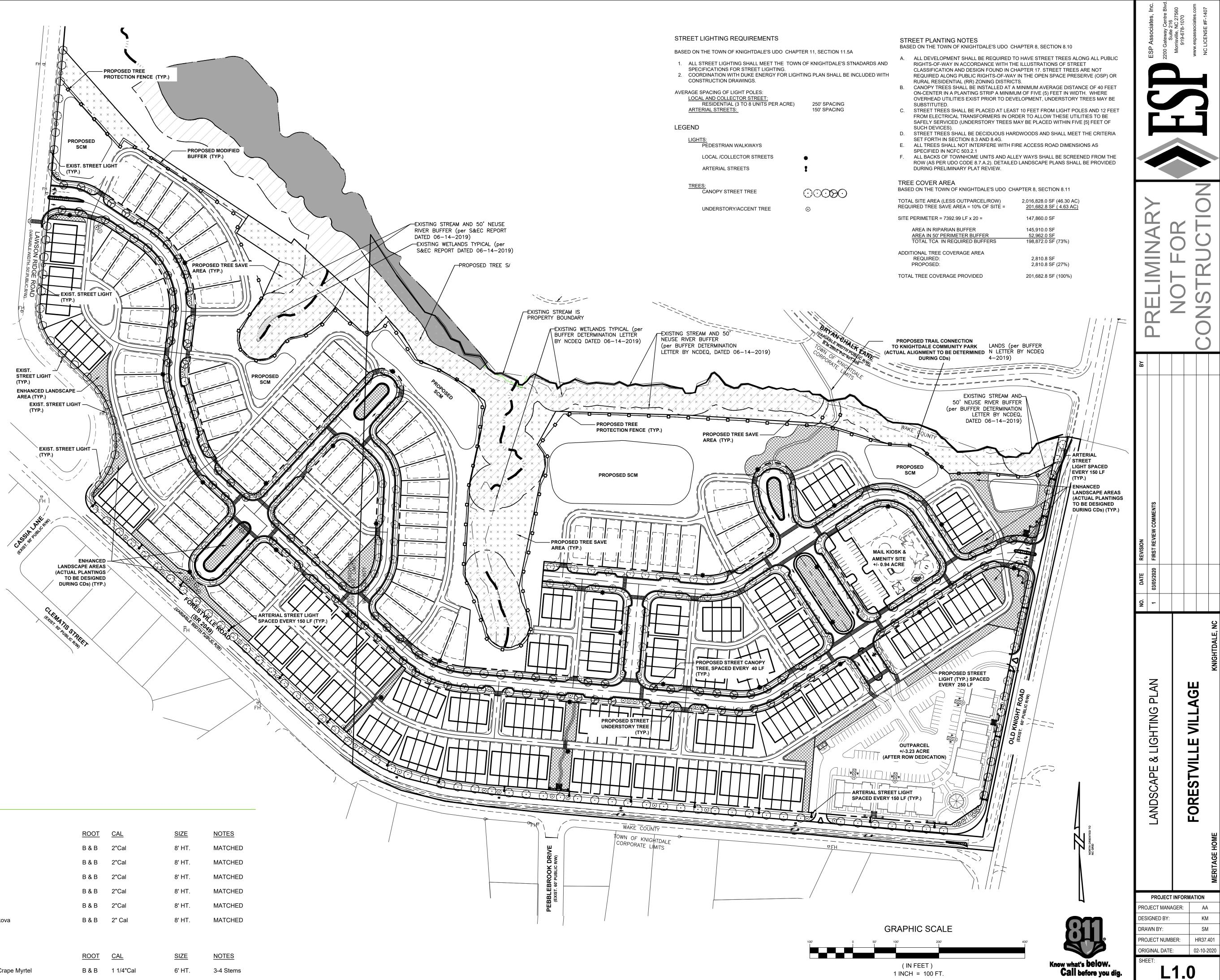


LANDSCAPE NOTES:

GENERAL LANDSCAPE NOTES:

- ALL MATERIALS AND METHODS OF CONSTRUCTION SHALL BE IN ACCORDANCE WITH THE TOWN OF KNIGHTDALE AND THE STATE OF NORTH CAROLINA STANDARDS AND SPECIFICATIONS. 2. ALL LANDSCAPE WORK SHALL BE PROVIDED BY OR UNDER THE SUPERVISION OF A LICENSED NC
- LANDSCAPE CONTRACTOR.
- 3. CONTRACTOR RESPONSIBLE FOR OBTAINING ANY NECESSARY PERMITS PRIOR TO START OF WORK.
- CONTRACTOR SHALL VERIFY ALL UTILITY LOCATIONS PRIOR TO INSTALLATION AND NOTIFY LANDSCAPE ARCHITECT IMMEDIATELY IF FIELD CONDITIONS WARRANT ADJUSTMENT OF PLANT MATERIALS. CONTRACTOR IS FULLY RESPONSIBLE FOR CONTACTING APPROPRIATE PARTIES AND ASSURING THAT ALL UTILITIES ARE LOCATED PRIOR TO CONSTRUCTION. ALL UTILITY LINES SHALL BE PROTECTED DURING THE CONSTRUCTION TO AVOID DAMAGE. THE CONTRACTOR SHALL BE RESPONSIBLE FOR REPAIRING ANY AND ALL UTILITIES, STRUCTURES, SITE APPURTENANCES, ETC. DAMAGED DURING CONSTRUCTION OR INSTALLATION OF PLANT MATERIAL AT CONTRACTOR'S EXPENSE.
- 5. COORDINATE LANDSCAPE INSTALLATION WITH ANY LIGHTING / IRRIGATION CONSTRUCTION. CONTRACTOR RESPONSIBLE FOR VERIFYING ALL SPECIFICATIONS AND INSTALLATION REQUIREMENTS OF IRRIGATION, LIGHTING, AND FENCING TO ENSURE THAT PRODUCTS ARE INSTALLED PROPERLY AND PER MANUFACTURER REQUIREMENTS AND LOCAL AGENCY CODES & RESTRICTIONS.
- ESP ASSOCIATES, INC. IS NOT RESPONSIBLE FOR INSTALLATION OR DESIGN OF LIGHTING, FENCING, OR IRRIGATION. THE INSTALLATION REQUIREMENTS AND DESIGN IS THE RESPONSIBILITY OF THE CONTRACTOR.
- CONTRACTOR IS RESPONSIBLE FOR PLACING BARRICADES, USING FLAG MEN, AND MAINTENANCE OF TRAFFIC AS NECESSARY TO ENSURE PUBLIC SAFETY
- 9. ALL DIMENSIONS AND ELEVATIONS SHALL BE VERIFIED IN THE FIELD PRIOR TO CONSTRUCTION. ANY DISCREPANCIES SHALL BE BROUGHT TO THE ATTENTION OF THE LANDSCAPE ARCHITECT.
- 10. THE LANDSCAPE CONTRACTOR SHALL FURNISH AND INSTALL ALL PLANT MATERIALS, LABOR AND OTHER MATERIALS NECESSARY TO COMPLETE THE WORK AS SHOWN ON THE PLANS AND DETAILS.
- 11. THE CONTRACTOR SHALL BE RESPONSIBLE FOR VERIFYING ALL QUANTITIES SHOWN IN THE PLANT SCHEDULE MATCH QUANTITIES ON THE PLANS AND PRIOR TO PRICING WORK. SHOULD DISCREPANCIES OCCUR, THE LANDSCAPE ARCHITECT SHALL BE NOTIFIED PRIOR TO BIDDING.
- 12. PLANT MATERIAL SUBSTITUTIONS TO BE APPROVED BY OWNER OR LANDSCAPE ARCHITECT PRIOR TO ORDERING PLANT MATERIAL. SUBSTITUTIONS OF PLANT MATERIAL NOT APPROVED BY OWNER OR LANDSCAPE ARCHITECT MAY BE REJECTED.
- 13. ALL PLANT MATERIAL SHALL MEET MINIMUM SIZE STANDARDS, INCLUDING THE MINIMUM HEIGHT, WIDTH, ROOT BALL SIZE AND NUMBER OF BRANCHES, SET FORTH IN THE LATEST EDITION OF THE "AMERICAN STANDARD FOR NURSERY STOCK" PUBLISHED BY THE AMERICAN ASSOCIATION OF NURSERYMEN (AAN) FOR THE TYPE OF TREE OR SHRUB AT THE TIME OF INSTALLATION.
- 14. ALL SHADE/CANOPY/STREET TREES SHALL BE GRADE 'A' SPECIMENS WITH A STRAIGHT MAIN LEADER AND FULL HEAD.
- 15. ALL PLANTS SHALL BE NURSERY GROWN UNDER THE SAME CLIMATE CONDITIONS AS THE LOCATION OF THE PROJECT FOR AT LEAST TWO YEARS BEFORE PLANTING. ALL PLANTS SHALL BE IN ACCORDANCE WITH GOOD HORTICULTURAL PRACTICES, HEALTHY, VIGOROUS, AND FREE OF INSECTS, EGGS, LARVE, DISEASES AND DEFECTS SUCH AS KNOTS, SUN-SCALD, INJURIES, ABRASIONS OR DISFIGUREMENT. PLANT MATERIAL COLLECTED FROM NATURALIZED AREAS SHALL BE REJECTED.
- 16. CALIPER, HEIGHT AND WIDTH SPECIFICATIONS INDICATED ON THE PLANT SCHEDULE SHALL TAKE PRECEDENCE OVER CONTAINER SIZE.
- 17. ALL TREES OF THE SAME VARIETY SHALL MATCH IN SHAPE AND SIZE WHEN INSTALLED AS GROUPS, ROWS OR STREET TREES.
- 18. PLANT SIZES SHOWN IN THE PLANT SCHEDULE ARE THE MINIMUM SIZES BEFORE PRUNING. ANY NECESSARY PRUNING SHALL BE PERFORMED AT THE TIME OF PLANTING. TREES AND SHRUBS OF LARGER SIZE MAY BE INSTALLED IF SIZES OF THE ROOTS OR BALLS ARE INCREASED PROPORTIONATELY
- 19. THE CONTRACTOR IS RESPONSIBLE FOR INSTALLING PLANTS TO MEET THE MINIMUM SIZE AND SPACING FOR CODE COMPLIANCE. FAILURE TO INSTALL THE PLANT MATERIAL PER THE PLAN AND PLANT SCHEDULE MAY JEOPARDIZE ISSUANCE OF FINAL CERTIFICATE OF OCCUPANCY. CONTRACTOR SHALL BE RESPONSIBLE FOR SCHEDULING INSPECTIONS OF PLANT MATERIAL.
- 20. ALL PLANTS SHALL BE BALLED AND BURLAPPED OR CONTAINER GROWN AS INDICATED IN THE PLANT SCHEDULE.
- 21. ALL PLANTS SHALL BE SUBJECT TO THE APPROVAL OF THE LANDSCAPE ARCHITECT BEFORE. DURING AND AFTER INSTALLATION FOR COMPLIANCE WITH REQUIREMENTS FOR NAME, VARIETY, SIZE, QUALITY AND INSTALLATION.
- 22. AREAS DAMAGED BY ACTIVITIES OF THE LANDSCAPE CONTRACTOR SHALL BE RE-SEEDED/RE-PLANTED AND REPAIRED AT NO ADDITIONAL COST TO THE OWNER.
- 23. CONTRACTOR SHALL PROVIDE TREE PROTECTION FENCING PER THE PLANS AND TREE PROTECTION FENCE DETAIL TO PROTECT ANY EXISTING TREES, SHRUBBERY AND PLANTING BEDS IN THE PLANTING AREA.
- 24. CONTRACTOR SHALL OBTAIN AUTHORIZATION PRIOR TO ANY CHANGES OF PLANT LOCATIONS DUE TO UTILITIES OR OTHER CONFLICTS. 25. NO WORK SHALL BE PERFORMED IN THE PUBLIC RIGHT-OF-WAY UNLESS ALL REQUIRED PERMITS
- ARE OBTAINED. 26. ALL EQUIPMENT AND TOOLS SHALL BE PLACED SO AS NOT TO INTERFERE OR HINDER PEDESTRIAN
- 27. CONTRACTOR SHALL COORDINATE ANY PLANTING OR IRRIGATION IN ANY RIGHT-OF-WAY WITH TOWN OF KNIGHTDALE, WAKE COUNTY, NCDOT, AND ANY OTHER APPLICABLE LOCAL TRANSPORTATION DEPARTMENTS AND REGULATORY AGENCIES AND ESP IF CONDITIONS

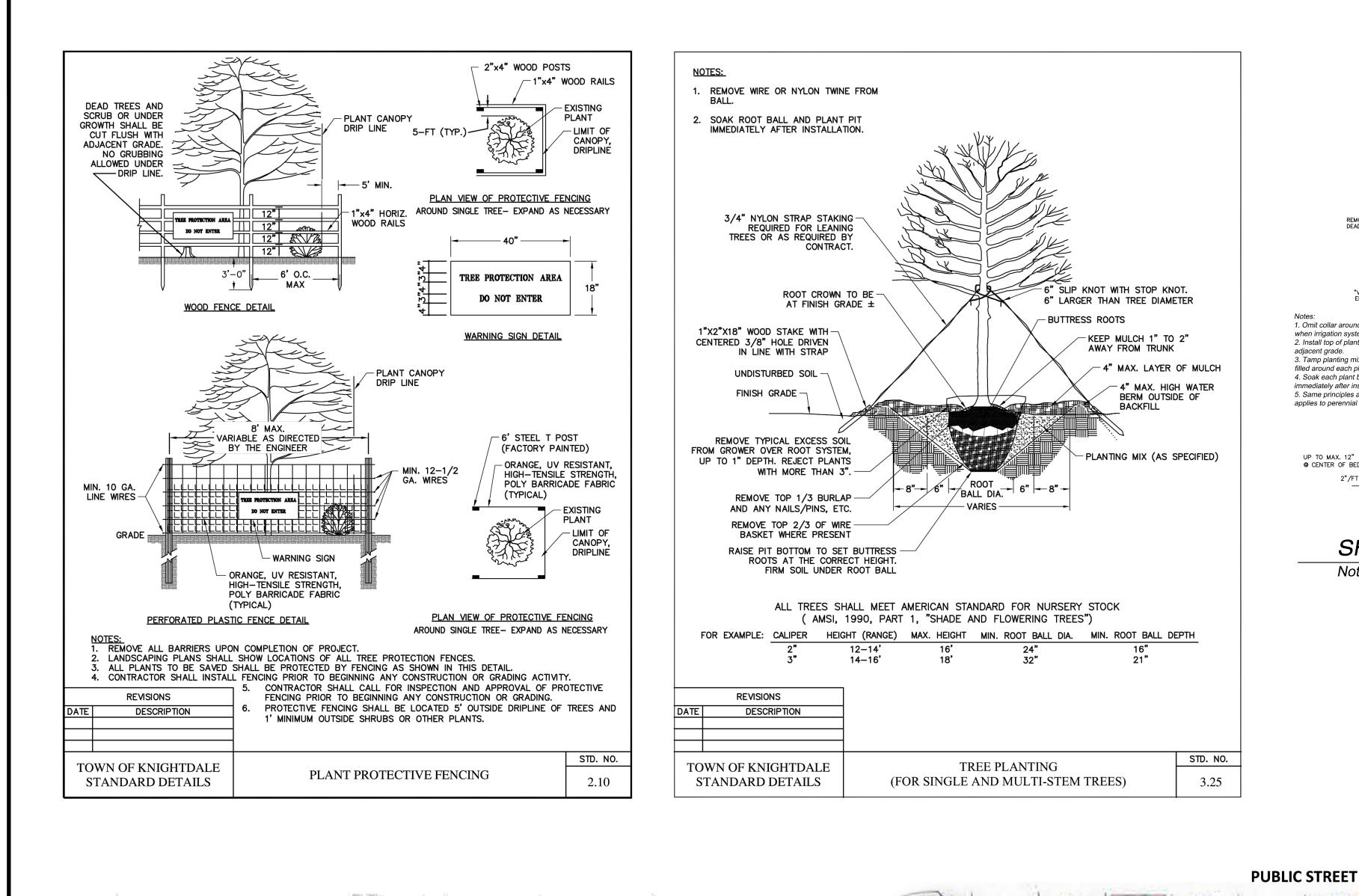
WARRANT ADJUSTMENTS TO PLANT MATERIAL AND LOCATIONS.

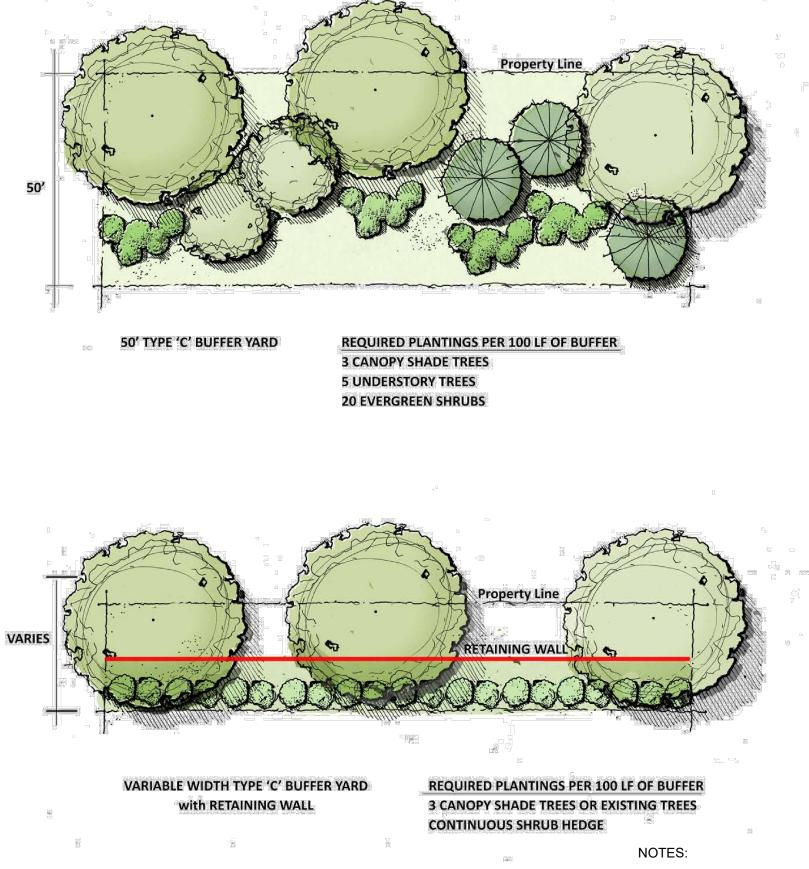


PLANT_SCHEDULE

OR VEHICULAR TRAFFIC FLOW.

<u>C/</u>	ANOPY STRE	EET TREES	<u> </u>					
		CODE	<u>QTY</u>	BOTANICAL NAME / COMMON NAME	<u>ROOT</u>	CAL	SIZE	NOTES
	de la construcción de la constru	ARFL	32	Acer floridanum / Southern Sugar Maple	B & B	2"Cal	8' HT.	MATCH
	\odot	ARSA	36	Acer saccharum / Sugar Maple	B & B	2"Cal	8' HT.	MATCH
	\odot	PICH	50	Pistacia chinensis / Pistachio	B & B	2"Cal	8' HT.	MATCH
	\odot	QUAC	69	Quercus acutissima / Sawtooth Oak	B & B	2"Cal	8' HT.	MATCH
	\otimes	ULPA	87	Ulmus parvifolia / Laceback Elm	B & B	2"Cal	8' HT.	MATCH
	\bigcirc	ZEVG	68	Zelkova serrata `Village Green` / Sawleaf Zelkova	B & B	2" Cal	8' HT.	MATCH
<u>1U</u>	NDERSTORY	STREET 1	REES					
		CODE	<u>QTY</u>	BOTANICAL NAME / COMMON NAME	<u>ROOT</u>	CAL	SIZE	NOTES
	٢	LIMU	92	Lagerstoemia indica 'Muskogee' / Muskogee Crape Myrtel	B & B	1 1/4"Cal	6' HT.	3-4 Sten



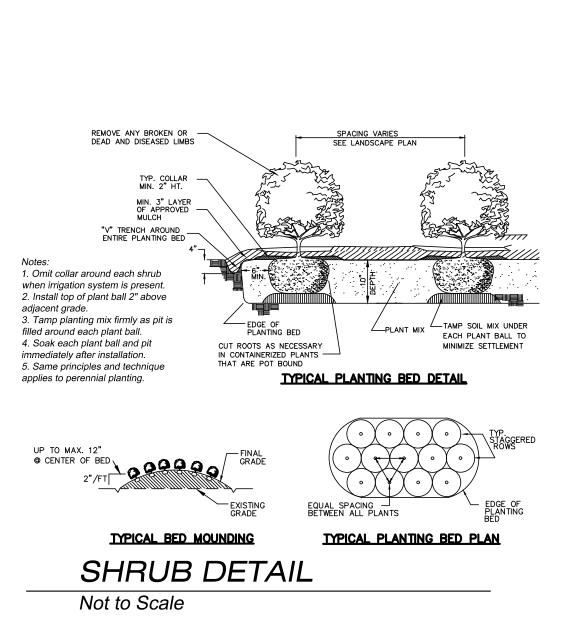


CANOPY AND UNDERSTORY TREES IN ALL NEW BUFFERS SHALL BE COMPRISED OF AT LEAST 40% BUT NO MORE THAN 60% OF EVERGREEN SPECIES.

SHRUBS SHALL BE A MINIMUM OF 80% EVERGREEN SPECIES.

TWO (2) DECIDUOUS SHADE TREES, MIN. 10' TALL TWLEVE (12) DECIDUOUS AND EVERGREEN UNDERSTORY TREES, MIN. 6' TALL THIRTY (30) MIX OF EVERGREEN AND FLOWERING SHRUBS, MIN.18" TALL





TOWNHOME SCREENING BUFFER



Roadway LED

The Roadway LED is a green solution and great fit for streets, roads, long, narrow areas and parking lots. This energy-efficient luminaire delivers the light where it is needed while increasing visibility and reducing spill light to adjoining properties. Choose low to medium light output on wood or fiberglass poles (or

mount on an existing pole). Available with one

to four fixtures per pole, depending on the

fixture/pole combination selected.

For additional information, visit us at

duke-energy.com/OutdoorLighting

or call us toll free at 966.769.6417.

LED 50 | 75 | 105 | 150 | 215 | 280 watts (Light Emitting Diode)

Fiberglass

Wood

Metal (special conditions)

Mounting heights 25', 30', 35' Color Gray, Black

Poles

4	DUKE
6	PROGRESS

light distribution pattern

Roa	dway	LED
	a see al 2	and the second second

Wattage	Light Pattern	IESNA Backlight-Upligh - Glare (BUG) Rating
LED 50	IESNA Type III (medium oval)	B1-U0-G1
LED 75	IESNA Type II (long oval)	B1-U0-G2
LED 105	IESNA Type II (long oval)	82-U0-G3
LED 150	IESNA Type III (medium oval)	82-U0-G2
LED 215	IESNA Type III (medium ovai)	B3-U0-G3
LED 280	IESNA Type III (medium oval)	B3-U0-G4

Color temperature: 4,000K Warm-up and restrike time: Instant on (no warm-up or restrike time)

Poles	avai	lable:	

Name	Mounting height	Color
Fiberglass	25', 30', 35'	Gray
Fiberglass	25', 30', 35'	Black (additional cost)
Wood	25', 30', 35'	Standard
Metal (special conditions)*	25', 30', 35'	Gray
Features		Benefits
Little or no installation cost		Frees up capital for other projects
Design services by lighting professionals	included	Meets industry standards and lighting ordinances
Maintenance included		Eliminates high and unexpected repair bills
Electricity included		Less expensive than metered service
Warranty included		Worry-free
One low monthly cost on your electric b	11	Convenience and savings for you
Turnkey operation		Provides hassle-free installation and service
Backed by over 40 years of experience		A name you can trust today and tomorrow

*2' raised foundation available when required.

©2013 Duke Energy Corporation 151807 7/15

Lighting requirements:

-250' max average spacing -4,800 lumen min; B1, U1, G1 max on local street -12,500 lumen min; B2, U2, G2 max on collector street

- Lighting should be placed in a manner to minimize the casting of shadows on sidewalks.

-Lighting shall be placed as far from street trees as the landscaping plan will allow.

-Lights on newly constructed streets shall be alternately staggered on each side of the street wherever -Lighting shall be placed at all street intersections, in street curves and at the end of any street or cul-de-sac.

-Fiberglass poles -Costs for upgrades paid by developer



ORIGINAL DATE:

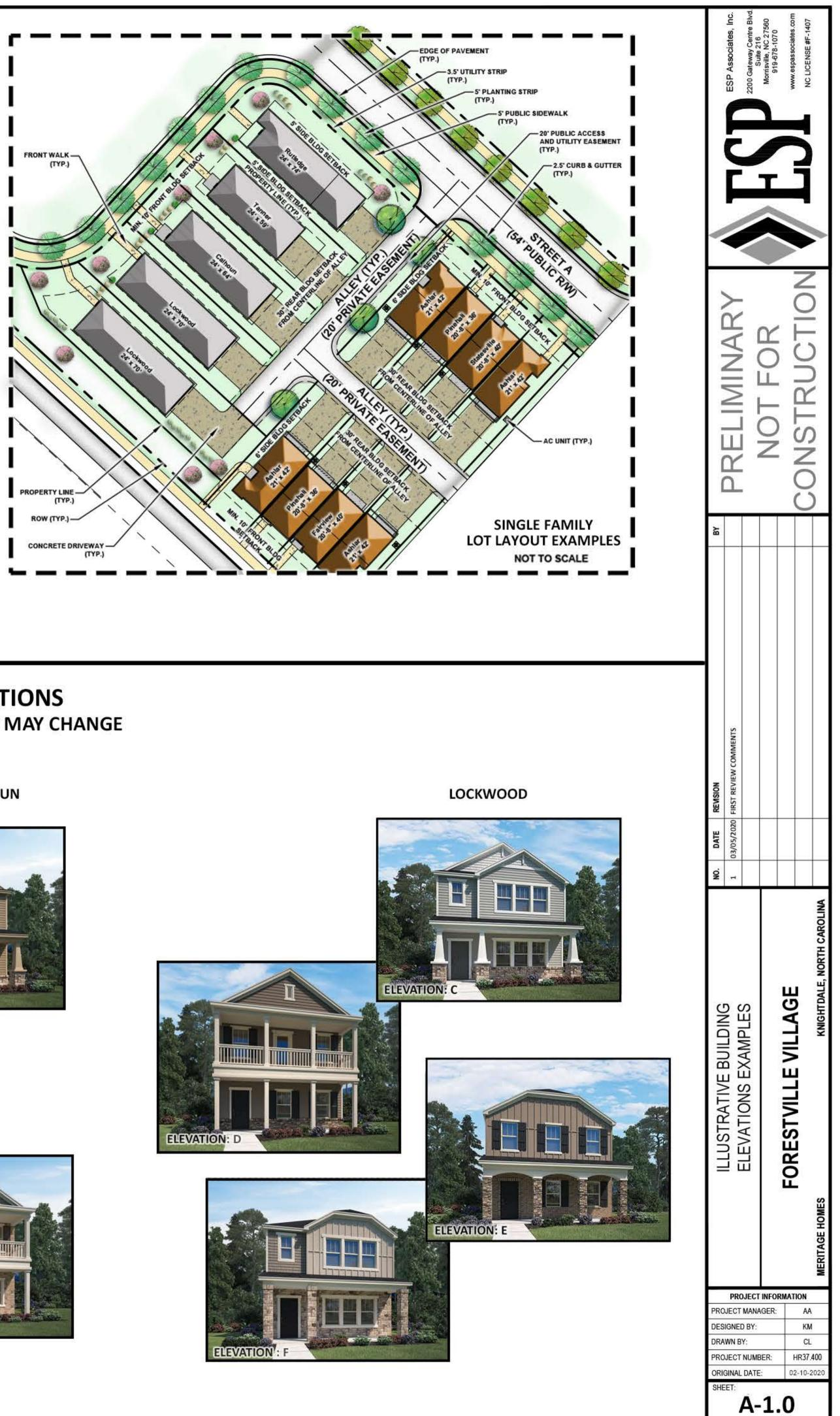
L1.1

02-10-2020

PROJECT INFORMATION OJECT MANAGER: AA SIGNED BY: KM AWN BY: SM OJECT NUMBER: HR37.4		NO. DATE REVISION 1 03/05/2020 FIRST REVIEW COMMENTS 1 03/05/2020 FIRST REVIEW COMMENTS 1 03/05/2020 FIRST REVIEW COMMENTS 1 03/05/2020 FIRST REVIEW COMMENTS	PRELIMINARY NOT FOR CONSTRUCTION	ESP Associates, ESP Associates, 2200 Gateway Centre Suite 216 Morrisville, NC 2756 919-678-1070 www.espassociates.c
MERITAGE HOME	KNIGHTDALE, NC			

Blvd.

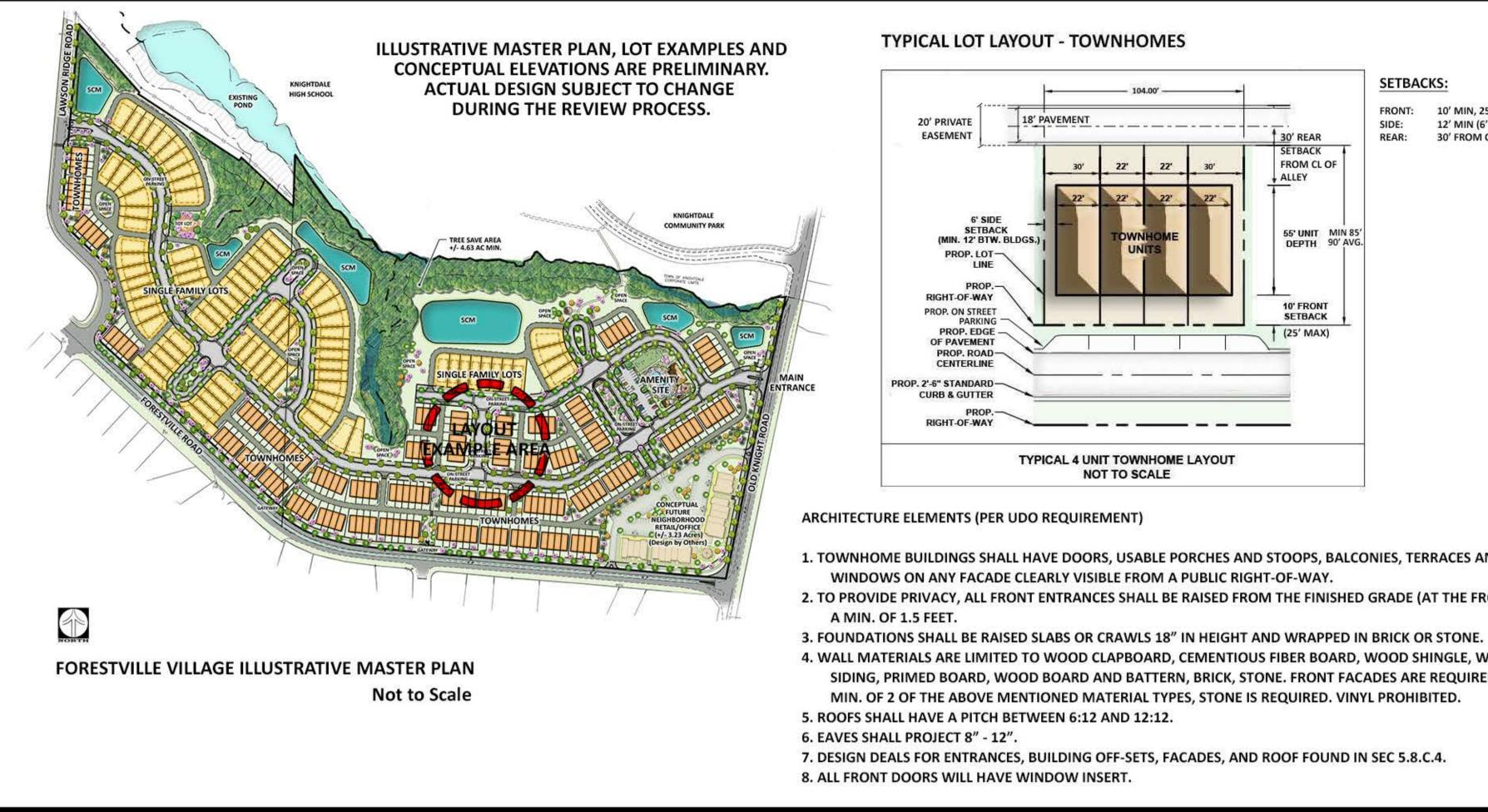












REPRESENTATIVE EXAMPLES OF TOWNHOME ELEVATIONS NOTE: THESE ELEVATIONS ARE CONCEPTUAL, ACTUAL COLORS AND MATERIALS MAY CHANGE



CONCEPTUAL TOWNHOME ELEVATIONS FOR UNITS FACING FORESTVILLE ROAD

1. TOWNHOME BUILDINGS SHALL HAVE DOORS, USABLE PORCHES AND STOOPS, BALCONIES, TERRACES AND/ OR

2. TO PROVIDE PRIVACY, ALL FRONT ENTRANCES SHALL BE RAISED FROM THE FINISHED GRADE (AT THE FRONTAGE LINE)


10' MIN, 25' MAX

12' MIN (6' PER SIDE) 30' FROM CENTERLINE OF ALLEY

4. WALL MATERIALS ARE LIMITED TO WOOD CLAPBOARD, CEMENTIOUS FIBER BOARD, WOOD SHINGLE, WOOD DROP SIDING, PRIMED BOARD, WOOD BOARD AND BATTERN, BRICK, STONE. FRONT FACADES ARE REQUIRED TO BE A



TOWNHOME LAYOUT EXAMPLE NOT TO SCALE



CONCEPTUAL TOWNHOME ELEVATIONS FOR INTERIOR TOWNHOME UNITS

ESP Associates, Inc. ESP Associates, Inc. 2200 Gateway Centre Blvd. Suite 216 Morrisville, NC 27560 919-678-1070 www.espassociates.com NC LICENSE #F-1407							
PRELIMINARY NOT FOR CONSTRUCTION							
BY	6 - 6						
NO. DATE REVISION	1 03/05/2020 FIRST REVIEW COMMENTS						
ILLUSTRATIVE BUILDING ELEVATIONS EXAMPLES			FORESTVILLE VILLAGE MERITAGE HOMES KNIGHTDALE, NORTH CAROLINA				
PROJECT INFOR PROJECT MANAGER: DESIGNED BY: DRAWN BY: PROJECT NUMBER: ORIGINAL DATE: SHEET: A-1.					MATION AA KM CL HR37.400 02-10-2020		







ESP Associates, Inc. 200 Gateway Centre Blvd., Suite 216 Morrisville, NC 27560 919.678.1070 www.espassociates.com



Forestville Village Commercial Parcel Exhibit

Illustrative renderings are conceptual. Actual design, location, and features subject to change.

ESP Job #HR37

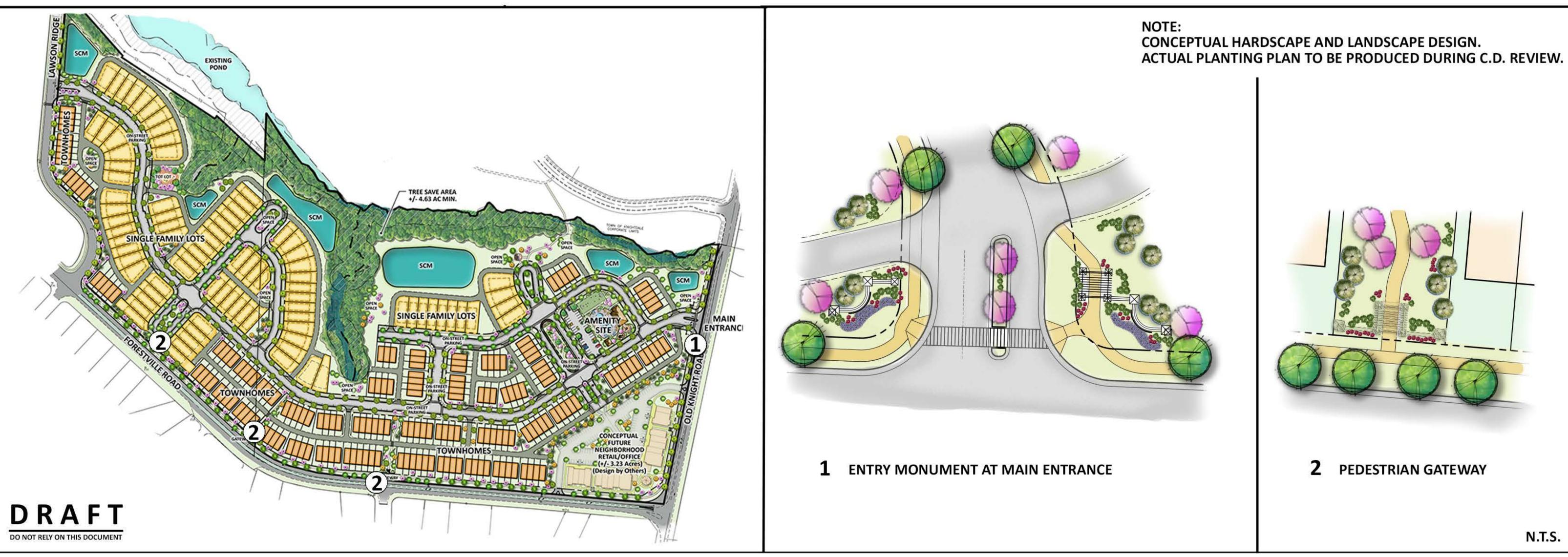
February 10,, 2020



EX-1



ENTRY MONUMENT AT MAIN ENTRANCE





ESP Associates, Inc. 200 Gateway Centre Blvd., Suite 216 Morrisville, NC 27560 919.678.1070 www.espassociates.com



Forestville Village Entry Monument Exhibits

subject to change.

ESP Job #HR37

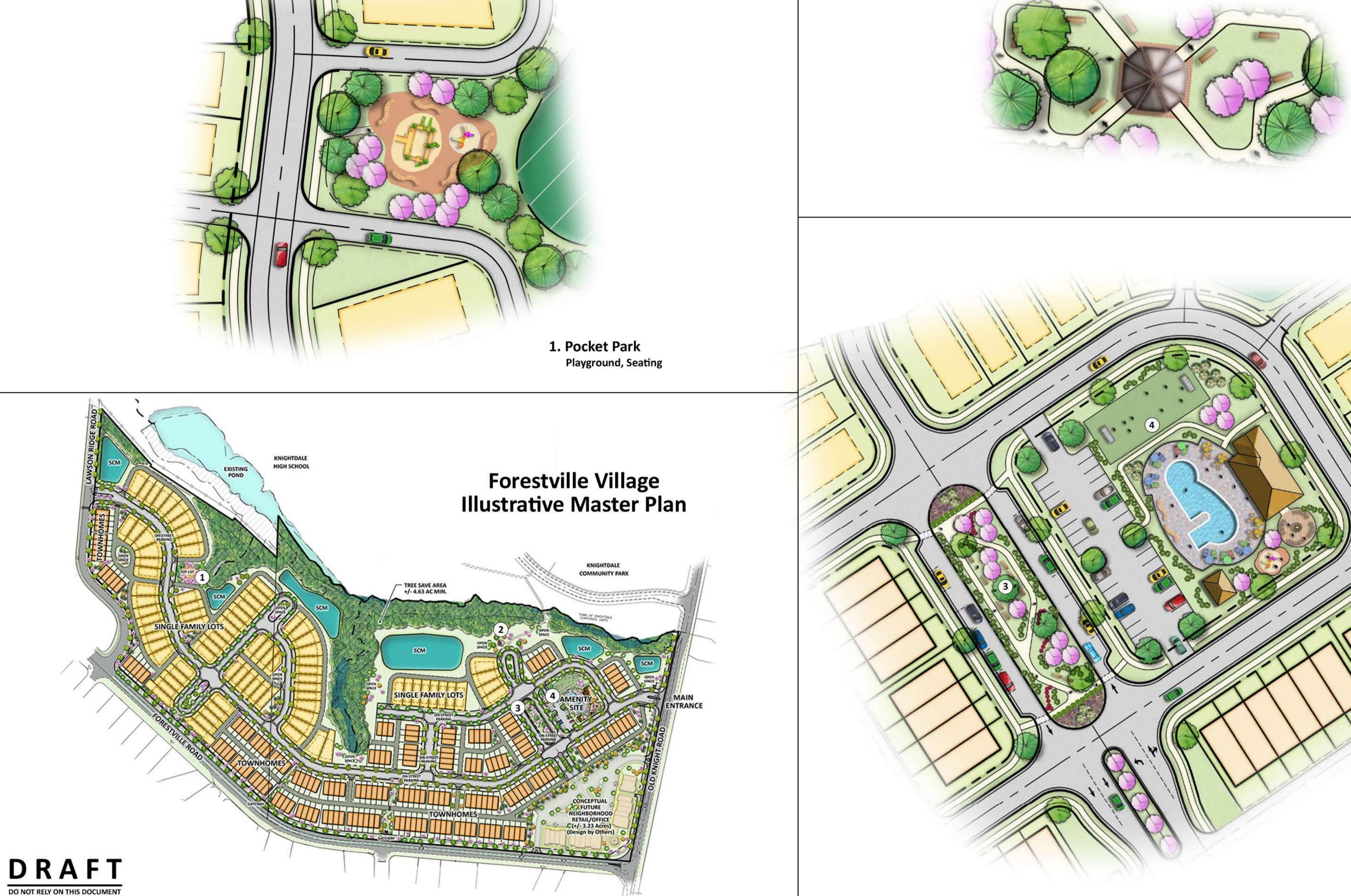
February 10, 2020

Illustrative renderings are conceptual Actual design, location and features



EX-2







ESP Associates, Inc. 2200 Gateway Centre Blvd., Suite 216 Morrisville, NC 27560 919.678.1070 www.espassociates.com



Forestville Village Open Space Exhibits

Illustrative renderings are conceptual. Actual design, location and features are subject to change.

ESP Job #HR37

February 10, 2020

2. Trailhead Gathering Space Gazebo, walking path, Seating

3. Linear Park Walking Paths, Seating

4. Amenity Center

Conceptual amenity center. Actual design to be produced during C.D. review. Amenity center will have the following committed elements: - clubhouse

- pool
- mail kiosk, open play field
- playground
 gathering space
 parking

N.T.S.



EX-3